

ENVIRONMENTAL RECORD SEARCH

for the site


SITES RESERVOIR, MAXWELL CA

performed for

DEPARTMENT OF WATER RESOURCES

03-04-2010





INTRODUCTION

This document, prepared in accordance with ASTM Standard E-1527-05 and 40 CFR 312.26; Reviews of Federal, State, Tribal, and local government records on 03-04-2010 at the request of DEPARTMENT OF WATER RESOURCES, reports the findings of BBL's investigation of environmental concerns in the vicinity of Sites Reservoir, Maxwell CA.

A total of 16 records were identified, representing 15 separate sites. None of these records relates to the subject site itself.

A total of 3 records with incomplete location information were found that could be close by the subject site.

The identified sites are grouped into two separate categories - sites with known environmental concerns (5) and sites which have just operating permits (10).

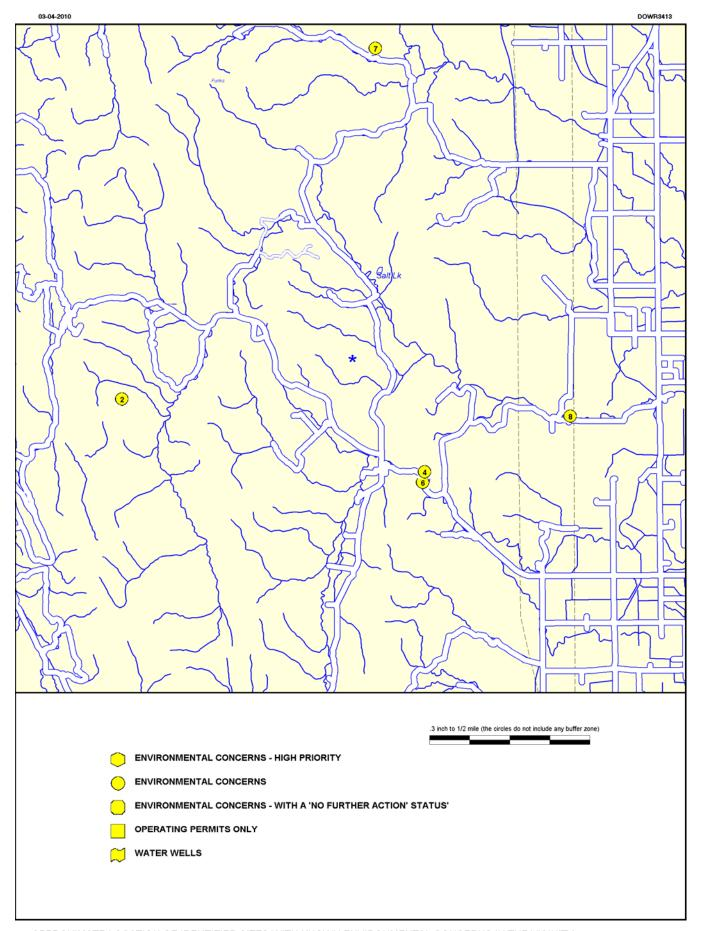
The report is divided into the following segments:

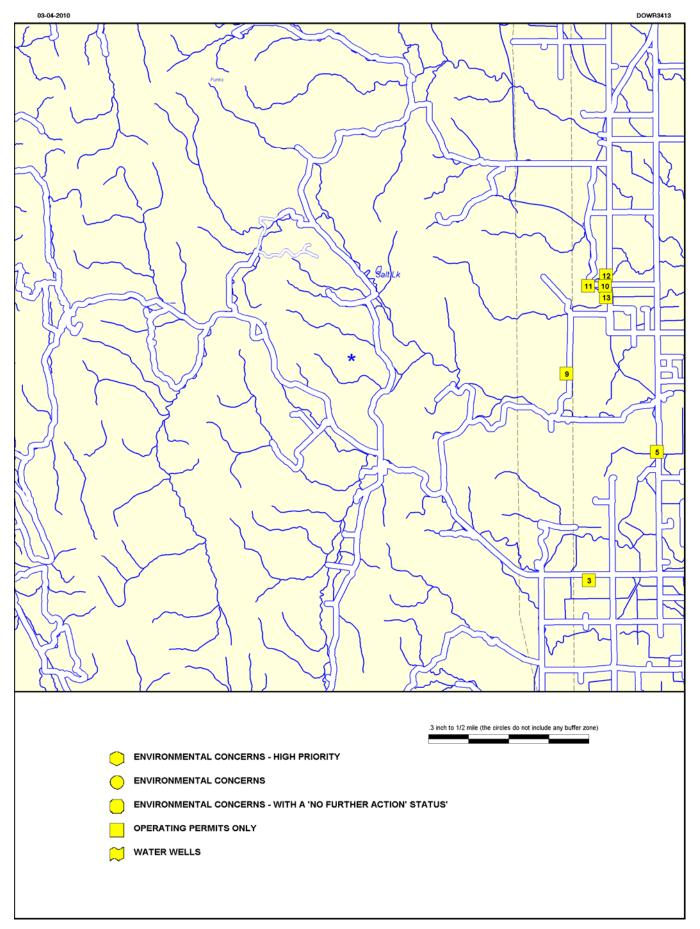
- Overview Table An overview of all the identified records of concern summarized by distance and source.
- Topographic Map of the surrounding area of the subject site.
- Contour Map of the surrounding area of the subject site.
- Present Aerial Photograph of the surrounding area of the subject site.
- Summary listing of the sources investigated and identified records in order of distance to the subject property for each of the categories Known Environmental Concerns and Operating Permits Only.
- Detailed Report listing of the sites with detailed status information.

SUBJECT SITE INFORMATION						
Address City Present Tenant	SITES RESERVOIR MAXWELL CA 95979 N/A	County Latitude Longitude Easting Northing Zone	39° 20' 29" 122° 21' 1" 555990m 4354652m 10			

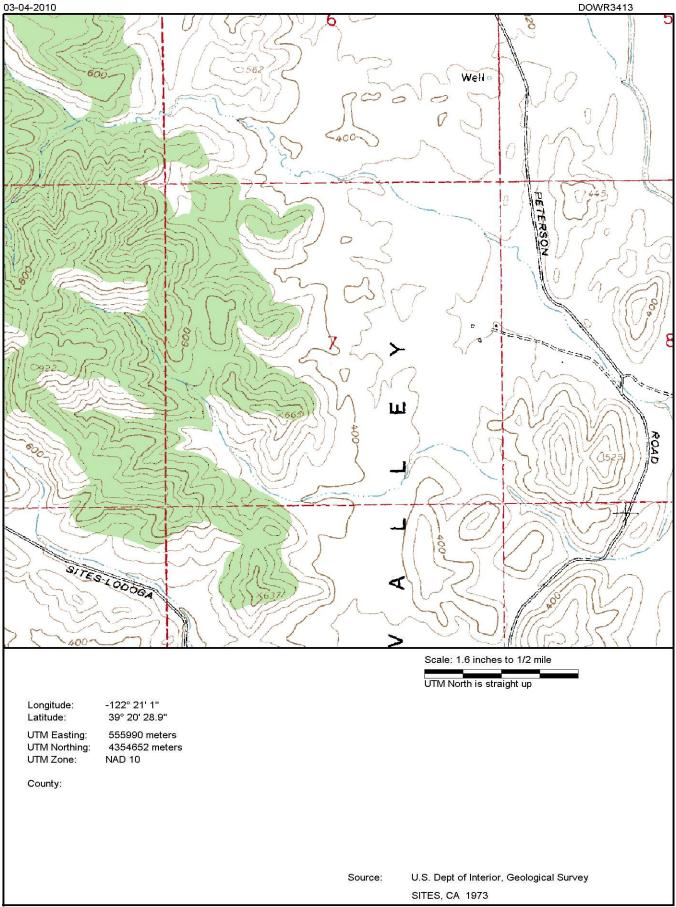
National Priority List	total
CERCLIS	1
NFRAP	1
Federal Facilities	1
Emergency Response Notification System 2	1
Hazardous Material Incident Report System 2 subject Targeted Brownfields Assessments 2 1/2 mile Site Enforcement Tracking Sytem 3 1/2 mile Enforcement Docket (DOCKET/CDETS) 3 1/4 mile Enforcement Docket (DOCKET/CDETS) 3 1/4 mile Integrated Compliance Information System 3 1/2 mile Integrated Compliance Information System 3 1/2 mile CORRACTS 3 1 mile RCRA - TSD Facilities 4 1/2 mile Indian LUST/VCP/UST 4 1/2 mile Indian LUST/VCP/UST 4 1/4 mile Federal Enforcement Dockets 4 1/4 mile Federal Lead 4 1 mile State Response 5 1/2 mile Voluntary Cleanup Program 5 1/2 mile Properties Needing Further Evaluation 5 1/2 mile Military Evaluation Sites 5 1/2 mile Expedited Remedial Action 5 1/2 mile Border Zone 6 1/2 mile School Property Evaluation Program 6 1/4 mile SMBRPD Land Use Restrictions 6 1/2 mile HWMP Deed/Land Use Restrictions 6 1/2 mile Corrective Action 6 1/2 mile Corrective Action 7 1/4 mile CALSITES - No Further Action 7 1/4 mile Cortese 7 1/2 mile 1/2 mile Cortese 7 1/2 m	1
Targeted Brownfields Assessments 2	
Site Enforcement Tracking Sytem 3 1/2 mile	
Enforcement Docket (DOCKET/CDETS) 3 1/4 mile C-Docket 3 1/4 mile Integrated Compliance Information System 3 1/2 mile CORRACTS 3 1 mile RCRA - TSD Facilities 4 1/2 mile Indian LUST/VCP/UST 4 1/2 mile Federal Enforcement Dockets 4 1/4 mile Federal Lead 4 1 mile State Response 5 1/2 mile Voluntary Cleanup Program 5 1/2 mile Properties Needing Further Evaluation 5 1/2 mile Military Evaluation Sites 5 1/2 mile Expedited Remedial Action 5 1/2 mile Border Zone 6 1/2 mile School Property Evaluation Program 6 1/4 mile School Property Evaluation Program 6 1/2 mile HWMP Deed/Land Use Restrictions 6 1/2 mile HWMP Deed/Land Use Restrictions 6 1/2 mile Corrective Action 6 1/2 mile Historical Sites<	
C-Docket 3 1/4 mile Integrated Compliance Information System 3 1/2 mile CORRACTS 3 1 mile RCRA - TSD Facilities 4 1/2 mile Indian LUST/VCP/UST 4 1/2 mile Federal Enforcement Dockets 4 1/4 mile Federal Lead 4 1 mile Federal Lead 4 1 mile State Response 5 1/2 mile Voluntary Cleanup Program 5 1/2 mile Properties Needing Further Evaluation 5 1/2 mile Military Evaluation Sites 5 1/2 mile Expedited Remedial Action 5 1/2 mile Border Zone 6 1/2 mile School Property Evaluation Program 6 1/4 mile SMBRPD Land Use Restrictions 6 1/2 mile HWMP Deed/Land Use Restrictions 6 1/2 mile Historical Sites 7 1/2 mile CALSITES - No Further Action 7 1/4 mile Cortese 7 1/2 mi	
Integrated Compliance Information System 3 1/2 mile	
CORRACTS 3 1 mile RCRA - TSD Facilities 4 1/2 mile Indian LUST/VCP/UST 4 1/2 mile Federal Enforcement Dockets 4 1/4 mile Federal Lead 4 1 mile State Response 5 1/2 mile Voluntary Cleanup Program 5 1/2 mile Properties Needing Further Evaluation 5 1/2 mile Military Evaluation Sites 5 1/2 mile Expedited Remedial Action 5 1/2 mile Border Zone 6 1/2 mile School Property Evaluation Program 6 1/4 mile SMBRPD Land Use Restrictions 6 1/2 mile HWMP Deed/Land Use Restrictions 6 1/2 mile Corrective Action 6 1/2 mile Historical Sites 7 1/2 mile CALSITES - No Further Action 7 1/4 mile Cortese 7 1/2 mile	
RCRA - TSD Facilities	
Indian LUST/VCP/UST	
Federal Enforcement Dockets 4 1/4 mile	
Federal Lead 4 1 mile State Response 5 1/2 mile Voluntary Cleanup Program 5 1/2 mile Properties Needing Further Evaluation 5 1/2 mile Military Evaluation Sites 5 1/2 mile Expedited Remedial Action 5 1/2 mile Border Zone 6 1/2 mile School Property Evaluation Program 6 1/4 mile SMBRPD Land Use Restrictions 6 1/2 mile HWMP Deed/Land Use Restrictions 6 1/2 mile Corrective Action 6 1/2 mile Historical Sites 7 1/2 mile CALSITES - No Further Action 7 1/4 mile Cortese 7 1/2 mile	
State Response 5 1/2 mile Voluntary Cleanup Program 5 1/2 mile Properties Needing Further Evaluation 5 1/2 mile Military Evaluation Sites 5 1/2 mile Expedited Remedial Action 5 1/2 mile Border Zone 6 1/2 mile School Property Evaluation Program 6 1/4 mile SMBRPD Land Use Restrictions 6 1/2 mile HWMP Deed/Land Use Restrictions 6 1/2 mile Corrective Action 6 1/2 mile Historical Sites 7 1/2 mile CALSITES - No Further Action 7 1/4 mile Cortese 7 1/2 mile	
Voluntary Cleanup Program 5 1/2 mile Properties Needing Further Evaluation 5 1/2 mile Military Evaluation Sites 5 1/2 mile Expedited Remedial Action 5 1/2 mile Border Zone 6 1/2 mile School Property Evaluation Program 6 1/4 mile SMBRPD Land Use Restrictions 6 1/2 mile HWMP Deed/Land Use Restrictions 6 1/2 mile Corrective Action 6 1/2 mile Historical Sites 7 1/2 mile CALSITES - No Further Action 7 1/4 mile Cortese 7 1/2 mile	
Properties Needing Further Evaluation 5 1/2 mile Military Evaluation Sites 5 1/2 mile Expedited Remedial Action 5 1/2 mile Border Zone 6 1/2 mile School Property Evaluation Program 6 1/4 mile SMBRPD Land Use Restrictions 6 1/2 mile HWMP Deed/Land Use Restrictions 6 1/2 mile Corrective Action 6 1/2 mile Historical Sites 7 1/2 mile CALSITES - No Further Action 7 1/4 mile Cortese 7 1/2 mile	
Military Evaluation Sites 5 1/2 mile Expedited Remedial Action 5 1/2 mile Border Zone 6 1/2 mile School Property Evaluation Program 6 1/4 mile SMBRPD Land Use Restrictions 6 1/2 mile HWMP Deed/Land Use Restrictions 6 1/2 mile Corrective Action 6 1/2 mile Historical Sites 7 1/2 mile CALSITES - No Further Action 7 1/4 mile Cortese 7 1/2 mile	
Expedited Remedial Action 5 1/2 mile Border Zone 6 1/2 mile School Property Evaluation Program 6 1/4 mile SMBRPD Land Use Restrictions 6 1/2 mile HWMP Deed/Land Use Restrictions 6 1/2 mile Corrective Action 6 1/2 mile Historical Sites 7 1/2 mile CALSITES - No Further Action 7 1/4 mile Cortese 7 1/2 mile	
Border Zone 6	
School Property Evaluation Program 6 1/4 mile SMBRPD Land Use Restrictions 6 1/2 mile HWMP Deed/Land Use Restrictions 6 1/2 mile Corrective Action 6 1/2 mile Historical Sites 7 1/2 mile CALSITES - No Further Action 7 1/4 mile Cortese 7 1/2 mile	
SMBRPD Land Use Restrictions 6 1/2 mile HWMP Deed/Land Use Restrictions 6 1/2 mile Corrective Action 6 1/2 mile Historical Sites 7 1/2 mile CALSITES - No Further Action 7 1/4 mile Cortese 7 1/2 mile	
SMBRPD Land Use Restrictions 6 1/2 mile HWMP Deed/Land Use Restrictions 6 1/2 mile Corrective Action 6 1/2 mile Historical Sites 7 1/2 mile CALSITES - No Further Action 7 1/4 mile Cortese 7 1/2 mile	
Corrective Action 6 1/2 mile Historical Sites 7 1/2 mile CALSITES - No Further Action 7 1/4 mile Cortese 7 1/2 mile	
Historical Sites 7 1/2 mile	
CALSITES - No Further Action 7 1/4 mile Cortese 7 1/2 mile	
Cortese 7 1/2 mile	
Leaking Underground Storage Tanks 7 1/2 mile	
Solid Waste Information System 8 1 mile	
Well Investigation Program 8 1 mile	
Drinking Water Program 8 1/2 mile	
Toxic Releases 8 1/2 mile	
Land Disposal Sites 9 1/2 mile	
Toxic Pits 9 1 mile	
Solid Waste Assessment Test 9 1 mile	
Environmental Concern References 1	1
Environmental Concern Sites 5	5
Operating Permits	
RCRA Generators 10 1/4 mile 3	3
SARA Title III,section 313 (TRIS) 10 1/4 mile 3 SARA Title III,section 313 (TRIS)	+
MILS Mineral Industry Location System 10 1 mile 4	4
Nuclear Regulatory Commission Licensees 11 1/4 mile	+ -
PCB Waste Handlers Database 11 1/4 mile PCB Waste Handlers Database 11 1/4 mile	+
Permit Compliance System (PCS) 11 1/4 mile	
AIRS Facility System (AFS) 11 1/4 mile 1 1/4 mile 1	1
Section Seven Tracking System 11 1/4 mile	+ '
FIFRA/TSCA tracking system 12 1/4 mile	
Federal Facilities Information System (FFIS) 12 1/4 mile	
Chemicals in Commerce Information System 12 1/4 mile	+
FINDS EPA Facility Index System 12 1/4 mile 12 1/4 mil	+
	4
	_
Operating Permits References 11 1 3 Operating Permits Sites 6 1 3	3
	15
Total References 12 1 3	15 10
Total Sites	15

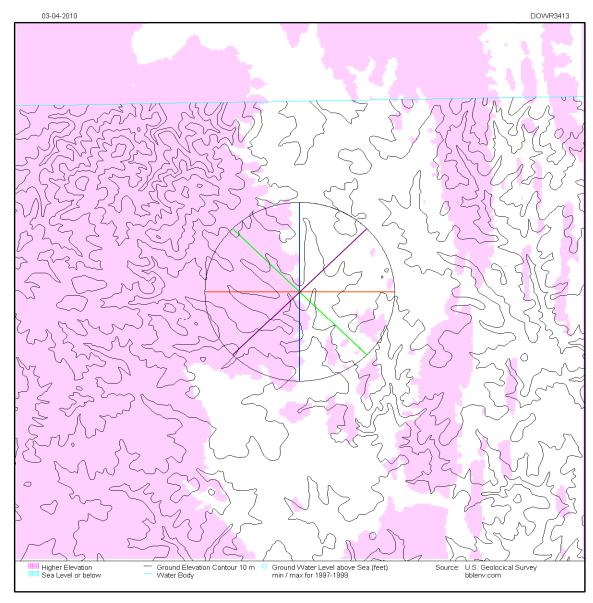
* The classification by distance takes into consideration physical property sizes by assuming a standard size.



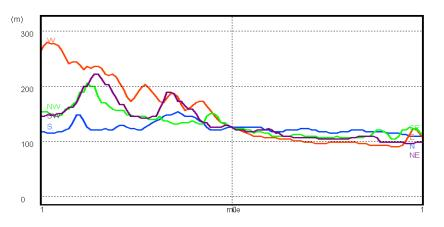


03-04-2010 DOWR3413 UNNAMED LOCATION K.C. WELLS, JR. SANDSTONE COMPANY QUARRY EMERALD FARMS MCGILVRAY QUARRY 14N/05W-17 M, 16N/04W-01,FINKS RD, 16N4W 1 17N/04M, 17N/04W-21, SWSWSW 4599 MC DERMOTT RD 17N/04W-28 M, NWNWNW 18N/04W-08 M, 2. 3. 4. 5. 6. 7. 8. 9. MIGGLVRAY QUARRY
TALBOT
DELEVAN COMPRESSOR STATION
COLUSA GENERATING STATION
SWINERTON & WALBERG DELEVAN PR
PACIFIC GAS AND ELECTRIC COMPA
PG&E-DELEVAN COMPRESSOR STAT
COLUMN COMPRESSOR STATE
DELEVAN COMPRESSOR STATE
COLUMN COLUMN COMPRESSOR STATE
COLUMN COL 5001 DELEVAN RD 5025 DELEVAN RD DIRKS & DELEVAN RD 4780 DIRKS RD 10. 11. 12. DIRKS RD & RD D, OFF HWY 5 DIRKS RD & RD D OFF HWY 5 13. PG&E- DELEVAN COMPRESSOR STATI UNKNOWN LOCATIONS
BANJAMIN P. BABER
PG&E PCB SPILL SITES
JIM OWENS CATTLE COMPANY MCDERMOTT RD, 17 32 A PCB SPILL SITES LADOGA ROAD-WEST OF MAXW17N4W 17






Elevation Contour overview map (6*6 mile)



Elevation Profiles (±1 mile)

CONTOUR DATA IN THE VICINITY OF THE SUBJECT SITE LOCATED AT SITES RESERVOIR, MAXWELL

03-04-2010 DOWR3413



Scale: 1 inch to 3168 feet

UTM North is straight up

 Longitude:
 -122° 21' 1"

 Latitude:
 39° 20' 28.9"

 UTM Easting:
 555990 meters

 UTM Northing:
 4354652 meters

 UTM Zone:
 NAD 10


County:

Project: Google Earth

Quadrangle:

Date: Present Film Type: Color

Source: U.S. Dept of Interior, Geological Survey



Date: 03-04-2010 Job: DOWR3413-S

INTRODUCTION

BBL has used its best effort but makes no claims as to the completeness or accuracy of the referenced government sources or the completeness of the search. Our records are frequently updated but only as current as their publishing date and may not represent the entire field of known or potential hazardous waste or contaminated sites. To ensure complete coverage of the subject property and surrounding area, sites may be included in the list if there is any doubt as to the location because of discrepancies in map location, zip code, address, or other information in our sources. For additional information call 858 793-0641.

In accordance with ASTM E-1527-05, the following government sources have been searched for sites at the street address, whithin the distances of the subject location listed below.

FEDERAL SOURCES

NPL National Priority List

EPA has prioritized sites with significant risk to human health and the environment. These sites receive remedial funding under the Comprehensive Environmental Response Conservation and Liability Act (CERCLA).

No listings within 1 mile radius of the subject site.

CERCLISComprehensive Environmental Response, Compensation, and Liability Information System

CERCLIS is a database used by the EPA to track activities conducted under the Comprehensive Environmental Response and Liability Act CERCLA (1980) and the amendment the Superfund Amendments and Reauthorization Act SARA (1986).

Sites to be included are identified primarily by the reporting requirements of hazardous substances Treatment, Storage and Disposal (TSD) facilities and releases larger than specific Reportable Quantities (RQ), established by EPA.

Using the National Oil and hazardous Substance Pollution Contingency Plan(National Contingency Plan) the EPA set priorities for cleanup.

The EPA rates National Contingency Plan sites according to a quantitative Hazard Ranking System (HRS) based on the potential health risk via any one or more pathways: groundwater, surface water, air, direct contact, and fire/explosion.

The EPA and state agencies seek to identify potentially responsible parties(PRP) and ultimately Responsible Parties (RP) who can be required to finance cleanup activities, either directly or through reimbursement of federal Superfund expenditures.

Any Institutional/Engineering controls issued under CERCLA are described in the status detail for each site. Sites delisted from the NPL list are included here.

No listings within half of a mile radius of the subject site.

NFRAP No Further Remedial Action Planned sites (CERCLIS)

Date: 03-04-2010 Job: DOWR3413-S

As of February 1995, CERCLIS sites designated 'No Further Remedial Action Planned' NFRAP have been removed from CERCLIS. NFRAP sites may be sites where, following an initial investigation, no contamination was found, contamination was removed quickly without the site being placed on the NPL, or the contamination was not serious enough to require Federal Superfund action or NPL consideration.

EPA has removed these NFRAP sites from CERCLIS to lift unintended barriers to the redevelopment of these properties. This policy change is part of EPA's Brownfields Redevelopment Program to help cities, states, private investors and affected citizens promote economic redevelopment of unproductive urban sites.

No listings within half of a mile radius of the subject site.

FEDFAC Federal Facilities

As part of the CERCLA program, federal facilities with known or suspected environmental problems, the Federal Facilities Hazardous Waste Compliance Docket is tracked separately to comply with a Federal Court order.

No listings within half of a mile radius of the subject site.

ERNS Emergency Response Notification System

The ERNS is a national computer database used to store information on unauthorized releases of oil and hazardous substances. The program is a cooperative effort of the Environmental Protection Agency, the Department of Transportation Research and Special Program Administration's John Volpe National Transportation System Center and the National Response Center.

There are primarily five Federal statutes that require release reporting the Comprehensive Environmental Response, Compensation and Liability Act (CERCLA) section 103; the Superfund Amendments and Reauthorization Act (SARA) Title III Section 304; the Clean Water Act of 1972(CWA) section 311(b)(3); and the Hazardous Material Transportation Act of 1974(HMTA section 1808(b).

This list has been researched within a quarter of a mile radius of the subject site.

DELEVAN COMPRESSOR STATION

5001 DELEVAN RD 5001 DELEVAN RD 0 mile E # 8 page 16 0 mile E # 8 page 16

HMIRS Hazardous Material Incident Report System

The Hazardous Material Report Incident Report Subsystem HMIRS of the Research and Special Programs Administration (RSPA) Hazardous Material Information System was established in 1971 to fulfill the requirements of the Federal hazardous material transportation law. Part 171 of Title 49, Code of Federal Regulations (49 CFR) contains the incident reporting requirements of carriers of hazardous materials. An unintentional release of hazardous materials meeting the criteria set forth in Section 171.16, 49 CFR, must be reported on DOT Form 5800.1. The data from the reports received are subsequently entered in the HAZMAT database.

No listings within the street address of the subject site.

TBA Targeted Brownfields Assessments

SITES RESERVOIR, MAXWELL

Page: 3

Date: 03-04-2010 Job: DOWR3413-S

EPA's Targeted Brownfields Assessment (TBA) program is designed to help states, tribes, and municipalities—especially those without EPA Brownfields Assessment Pilots/Grants—minimize the uncertainties of contamination often associated with brownfields. Targeted Brownfields Assessments supplement and work with other efforts under EPA's Brownfields Program to promote the cleanup and redevelopment of brownfields. EPA's TBA assistance is available through two sources: directly from EPA through EPA Regional Brownfields offices under Subtitle A of the law, and from state or tribal voluntary response program offices receiving funding under Subtitle C of the law

No listings within half of a mile radius of the subject site.

SETS Site Enforcement Tracking System (SETS)

When expanding Superfund monies at a CERCLA (Comprehensive Environmental Response, Compensation and Liability Act) Site, EPA must conduct a search to identify parties with potential financial responsibility for remediation of uncontrolled hazardous waste sites. EPA regional Superfund Waste Management Staff issue a notice letter to the potentially responsible party (PRP). The status field contains the EPA ID number and name of the site where the actual pollution occurred.

No listings within half of a mile radius of the subject site.

DO Enforcement Docket System (DOCKET)/Consent Decree Tracking System (CDETS)

DOCKET tracks civil judicial cases against environmental polluters, while CDETS processes court settlements, called consent decrees.

No listings within a quarter of a mile radius of the subject site.

CD Criminal Docket System (C-DOCKET)

The Criminal Docket System is a comprehensive automated system for tracking criminal enforcement actions. C-Docket handles data for all environmental statues and tracks enforcement actions from the initial stages of investigations through conclusion.

No listings within a quarter of a mile radius of the subject site.

ICIS Integrated Compliance Information System (ICIS)

ICIS is the Integrated Compliance Information System and provides a database that, when complete, will contain integrated Enforcement and Compliance information across most of EPA's programs. The vision for ICIS is to replace EPA's independent databases that contain Enforcement data with a single repository for that information. Currently, ICIS contains all Federal Administrative and Judicial enforcement actions. This information is maintained in ICIS by EPA in the Regional offices and it Headquarters. A future release of ICIS will replace the Permit Compliance System (PCS) which supports the NPDES and will integrate that information with Federal actions already in the system. ICIS also has the capability to track other activities occurring in the Region that support Compliance and Enforcement programs. These include; Incident Tracking, Compliance Assistance, and Compliance Monitoring.

No listings within half of a mile radius of the subject site.

RCRA RCRA Violators List (CORRACTS)

Date: 03-04-2010 Job: DOWR3413-S

The Resource Conservation and Recovery Act of 1976 provides for "cradle to grave" regulation of hazardous wastes. RCRA requires regulation of hazardous waste generators, transporters, and storage/treatment/disposal sites. Evaluation to potential violations, ranging from manifest requirements to hazardous waste discharges, is typically conducted by the US EPA. This database is also known as Corrective Action Report (CORRACTS)

If enforcement is required, it is typically delegated to a state agency.

Any Institutional/Engineeering controls issued under CORRACTS are described in the status detail for each site

No listings within 1 mile radius of the subject site.

RCRA-D Resource Conservation and Recovery Information System - Treatment, Storage & Disposal

The Environmental Protection Agency regulates the treatment, storage and disposal of hazardous material through the Resource Conservation and Recovery Act (RCRA). All hazardous waste TSD facilities are required to notify EPA of their existence by submitting the Federal Notification of Regulated Waste Activity Form (EPA Form 8700-12) or a state equivalent form as well as part A (EPA form 8700-23) and Part B of their Hazardous Waste Permit Application.

Status Codes: I Incinerator

T Storage/Treatment facility other than Incinerator

D Land Disposal Facility

No listings within half of a mile radius of the subject site.

INDN Indian REservation LUST/VCP/UST

This database includes all environmental records from Indian Reservations such as Leaking Underground Tanks (LUST), Voluntary Cleanup Program (VCP) and Underground Storage Tanks (UST)

No listings within half of a mile radius of the subject site.

FD Federal Enforcement Dockets

The US EPA, Office of Enforcement, maintains a list of sites under enforcement by the US EPA.

No listings within a quarter of a mile radius of the subject site.

CALIFORNIA STATE SOURCES

FL State Response Sites - Federal Lead

SITES RESERVOIR, MAXWELL

Page:

Date: 03-04-2010 Job: DOWR3413-S

The Site Mitigation and Brownfields Reuse Database (SMBRD) identifies certain high priority hazardous were the U.S. EPA is the lead agency. These sites are typically proposed, on or delisted from the National Priority List.

No listings within 1 mile radius of the subject site.

SR State Response Sites

The Site Mitigation and Brownfields Reuse Database (SMBRD) identifies certain potential hazardous waste sites. These are confirmed release sites where DTSC is involved in remediation, either in a lead or oversight capacity and deemed generally high-priority and high potential risk.

The information has been compiled into this database by the California Environmental Protection Agency, Department of Toxic Substance Control (DTSC) in accordance with Section 25359.6 of the California Health and Safety Code.

No listings within half of a mile radius of the subject site.

VCP Voluntary Cleanup Program

This category contains low threat level properties with either confirmed or unconfirmed releases and the project proponents have requested that DTSC oversee investigation and/or cleanup activities and have agreed to provide coverage for DTSC's costs.

No listings within half of a mile radius of the subject site.

FE Properties Needing Further Evaluation

This category of Envirostor, formerly The Site Mitigation and Brownfields Reuse Program Database SMBRPD, contains properties that are suspected, but unconfirmed, contaminated sites that need or have gone through an investigation and assessment process. If a site is found to have confirmed contamination, it will change from Evaluation to either a State Response or Voluntary Cleanup site type. Sites found to have no contamination at the completion of the investigation and assessment process result in a No Action Required (for Phase 1 assessments) or No Further Action (for Phase 2 assessments) determination.

No listings within half of a mile radius of the subject site.

ME Military Evaluation Sites

This category the Site Mitigation and Brownfields Reuse Program Database SMBRPD, contains Formerly Used Defense Sites (FUDS) and Open or Closed military facilities with confirmed or unconfirmed releases and where DTSC is involved in investigation and/or remediation, either in a lead or support capacity. Sites with confirmed releases are generally considered high-priority and high potential risk.

No listings within half of a mile radius of the subject site.

EP Expedited Remedial Action Program

The Expedited Remedial Action Program is a pilot program limited to 30 sites. These are confirmed release sites worked on by Responsible Parties with oversight of the cleanup by DTSC. These confirmed sites are generally high-priority and high potential risk.

Date: 03-04-2010 Job: DOWR3413-S

No listings within half of a mile radius of the subject site.

BZ Border Zone Properties

These sites went through the Hazardous Waste Property or Border Zone Property evaluation and formal determination process. (Chapter 6.5, Health and Safety Code section 25221.)

No listings within half of a mile radius of the subject site.

SCH School Property Evaluation Program Properties

This category the Site Mitigation and Brownfields Reuse Program Database (SMBRPD), contains proposed and existing school sites that are being evaluated by DTSC for possible hazardous materials contamination. School sites are further defined as Cleanup (remedial actions occurred) or Evaluation (no remedial action ccurred) based on completed activities. All proposed school sites that will receive State funding for acquisition or construction are required to go through a rigorous environmental review and cleanup process under DTSC's oversight.

No listings within a quarter of a mile radius of the subject site.

LUR Brownfields Reuse Program Facility Sites with Land Use Restrictions

The DTSC Site Mitigation and Brownfields Reuse Program (SMBRP) list includes sites cleaned up under the program's oversight and generally does not include current or former hazardous waste facilities that required a hazardous waste facility permit. The list represents land use restrictions that are active. Some sites have multiple land use restrictions.

No listings within half of a mile radius of the subject site.

DR Hazardous Waste Management Program Facility Sites with Deed / Land Use Restriction

The DTSC Hazardous Waste Management Program (HWMP) has developed a list of current or former hazardous waste facilities that have a recorded land use restriction at the local county recorder's office. The land use restrictions on this list were required by the DTSC HWMP as a result of the presence of hazardous substances that remain on site after the facility (or part of the facility) has been closed or cleaned up. The types of land use restriction include deed notice, deed restriction, or a land use restriction that binds current and future owners.

No listings within half of a mile radius of the subject site.

Date: 03-04-2010 Job: DOWR3413-S

Permitted and Corrective Action sites are RCRA-permitted facilities undergoing cleanup activities or permitted to handle Hazardous Waste.

No listings within half of a mile radius of the subject site.

HIS Historical Site

This category of The Site Mitigation and Brownfields Reuse Program Database (SMBRPD), contains sites from an older database where no site type was identified. Most of these sites have a status of Referred or No Further Action. DTSC is working to clean up this data by identifying an appropriate site type for each Historic site.

No listings within half of a mile radius of the subject site.

CALS CALSITES - No Further Action

This section includes the sites on the Calsite list, which have been flagged for no further action by the California Environmental Protection Agency, Department of Toxic Substance Control (DTSC) in accordance with Section 25359.6 of the California Health and Safety Code.

No listings within a quarter of a mile radius of the subject site.

CORTESE State of California Office of Planning and Research

This database is a consolidation of information from various sources. It is maintained by the State Office of Planning and Research and lists potential and confirmed hazardous waste or substances sites.

Facilities that have been reported elsewhere in this report will not be included in the listing below.

Status Codes:	WRCBT	Tank leaks.
		Compiled by Water Resource Control Board
	DHS1	Abandoned hazardous waste site.
		Compiled by Toxic Substance Control Div. of DHS
	DHS2	Contaminated public water drinking wells serving less than 200 connections.
		Compiled by Env. Health Div. of DHS
	DHS3	Contaminated public water drinking wells serving more than 200 connections
	DHS5	Sites pursuant to section 25356 of the Health and Safety Code (see BEP)
	CWMB	Solid waste disposal sites with known migration of hazardous waste

No listings within half of a mile radius of the subject site.

LUST Leaking Underground Storage Tanks - California State

The Leaking Underground Storage Tanks Information System is maintained by the State Water Resource Board pursuant to Section 25295 of the Health and Safety Code.

This section includes tank cases located on militay installation.

Status Codes: 0 No action

Leak being confirmed

3A Prel site assessment workplan submitted

Date: 03-04-2010 Job: DOWR3413-S

3B Prel site assessment underway
5C Pollution characterization
5R Remediation plan
7 Remedial action underway
8 Post remedial action monitoring
9 Case closed
P Case purged from agency list

No listings within half of a mile radius of the subject site.

SWIS Solid Waste Information System

As legislated under the Solid Waste Management and Resource Recovery Act of 1972, the California Waste Management Board maintains lists of certain facilities, i.e. Active solid waste disposal sites, Inactive or Closed solid waste disposal sites and Transfer facilities.

No listings within 1 mile radius of the subject site.

WIP Well Investigation Program

The Well Investigation Program (AB1803) identifies groundwater that is already contaminated and empowers the California Department of Health Services and local health officers to order ongoing monitoring programs. The focus of this program is to monitor and protect drinking water.

No listings within 1 mile radius of the subject site.

WQ Drinking Water Program

The California Health and Safety Code section 116275-116300 stipulates that it is the intent of the Legislature to improve laws governing drinking water quality to improve upon the minimum requirements of the federal Safe Drinking Water Act Amendments of 1986, to establish primary drinking water standards that are at least as stringent as those established under the federal Safe Drinking Water Act, and to establish a program under this chapter that is more protective of public health than the minimum federal requirements.

In order to provide for the orderly and efficient delivery of safe drinking water the State Department of Health Services collect information on the quality of public drinking water wells under the California Drinking Program.

Below, the latest and maximum analysis of contaminants are reported (only positive reading are included). MCL is the Maximum Contaminant Level or enforceable drinking water standard. RPHL is the Recommended Public Health Level. Additional information is available upon request.

No listings within half of a mile radius of the subject site.

REGIONAL SOURCES

Date: 03-04-2010

Job: DOWR3413-S

NT Toxic Releases

The California Regional Water Quality Control Boards or local Department of Health Services keeps track of toxic releases to the environment. These lists are known as Unauthorized Releases, Spill, Leaks, Investigations and Cleanups (SLIC), Non-Tank Releases, Toxics List or similar, depending on the local agency.

No listings within half of a mile radius of the subject site.

LD Land Disposal Sites

The Land Disposal program managed by the State Water Control Board, regulates the waste discharge to land for treatment, storage and disposal in waste management units. Waste management units include waste piles, surface impoundments, and landfills. California Code of Regulations (CCR) Title 23, (Chapter 15) contains the regulatory requirements for hazardous waste. CCR Title 27, contains the regulatory requirements for wastes other than hazardous waste.

No listings within half of a mile radius of the subject site.

TPC Toxic Pits

The Toxic Pits Clean-Up Act (Katz Bill) places strict limitations on the discharge of liquid hazardous wastes into surface impoundment, toxic ponds, pits and lagoons. Regional Water Quality Control Boards are required to inspect all surface impoundment annually, in addition, every facility was required to file a Hydrogeological Assessment Report. Recent legislation allows the Department of Health Services to exempt facilities that closed on or before December 31, 1985, if a showing is made that no significant environmental risk remains (AB1046).

Special exemption provisions have been created for surface impoundment that receive mining wastes.

No listings within 1 mile radius of the subject site.

SWAT Solid Waste Assessment Test - Regional

This program, provided for under the Calderon legislation (Section 13273 of the Water Code), requires that disposal sites with more than 50,000 cubic yards of waste provide sufficient information to the regional water quality control board to determine whether or not the site has discharged hazardous substances which will impact the environment.

Site operators are required to file Solid Waste Assessment Test reports on a staggered basis. Operators of the 150 highest ranking (Rank 1) sites were required to submit Solid Waste Assessment Tests by July 1, 1987, Rank 2 in 1988 and so on.

Operators submit water quality tests to the Regional Water Quality Control Board, describing surface and groundwater quality and supply; and the geology within 1 mile of the site. Air quality tests are submitted to the local Air Quality Management District or Air Pollution Control District.

This program is currently not funded and thus not updated.

Date: 03-04-2010 Job: DOWR3413-S

Status Codes: Facilities or sites are ranked within each region on a scale 1-15 according to priority.

No listings within 1 mile radius of the subject site.

OPERATING PERMITS

Various agencies issue operating permits or regulate the handling, movements, storage and disposal of hazardous materials and require mandatory reporting. The inclusion in this section does not imply that an environmental problem exists presently or has in the past.

RCRA-G Resource Conservation and Recovery Information System - Generators

The Environmental Protection Agency regulates generators of hazardous material through the Resource Conservation and Recovery Act (RCRA). All hazardous waste generators are required to notify EPA of their existence by submitting the Federal Notification of Regulated Waste Activity Form (EPA Form 8700-12) or a state equivalent form. The notification form provides basic identification information and specific waste activities.

Status Codes:

- L Generators who generate at least 1000 kg/mo of non-acutely hazardous waste (or 1 kg/mo of acutely hazardous waste).
- S Generators who generate 100 kg/mo but less than 1000 kg/mo of non-acutely haz waste.
- T Transporter.

This list has been researched within a quarter of a mile radius of the subject site.

COLUSA GENERATING STATION	5025 DELEVAN RD	0 mile E	# 9 page 18
PACIFIC GAS AND ELECTRIC COMPA	4780 DIRKS RD	0 mile E	# 11 page 19
PG&E- DELEVAN COMPRESSOR STATI	DIRKS RD & RD D OFF HWY 5	0 mile E	# 13 page 20

SARA SARA Title III, section 313 (TRIS)

Title III of the Superfund Amendments and Reauthorization Act, Section 313, also known as Emergency Planning and Community Right-to-Know Act of 1986 requires owners or operators of facilities with more than 10 employees and are listed under Standard Industrial Classification(SIC) Codes 20 through 39 to report the manufacturing, processing or use of more than a threshold of certain chemical or chemical categories listed under section 313. This data base is also known as Toxic Release Information System (TRIS).

Below summary information for the last five year period is reported grouping the releases into air, water, underground injection, land, public offsite treatment (potw) and transportation offsite.

No listings within a quarter of a mile radius of the subject site.

MILS Mineral Industry Location System

The U.S. Bureau of Mines maintains the Minerals Availability System/Mineral Industry Location System (MAS/MILS) database.

The MILS part covers more over 200,000 mineral occurrences, deposits, mines and processing plants in the United States. The information is used

to support government agencies which have land-use planning responsibilities. These agencies look to the Bureau of Mines both for mineral resource

Date: 03-04-2010 Job: DOWR3413-S

assessments and for help identifying and remediating inactive and abandoned mine hazards.

This list has been researched within 1 mile radius of the subject site.

UNNAMED LOCATION 14N/05W-17 M, 0 mile W page 15 17N/04 M, 17N/04W-21 , SWSWSW SANDSTONE COMPANY QUARRY 0 mile SE # 4 page 15 17N/04W-28 M, NWNWNW MCGILVRAY QUARRY 0 mile SE # 6 page 15 **TALBOT** 18N/04W-08 M. 0 mile N page 15

NC Nuclear Regulatory Commission Licensees

The Nuclear Regulatory Commission, Office of Nuclear Material Safety and Safeguards has been mandated (10 CFR Ch 1.42) to protect the public health and safety, the common defense and security, and the environment by licensing, inspection, and environmental impact assessment for all nuclear facilities and activities, and for the import and export of special nuclear material.

No listings within a quarter of a mile radius of the subject site.

PCB PCB Waste Handlers Database

The U.S. Environmental Protection Agency tracks generators, transporters, commercial stores and/or brokers and disposers of PCB's in accordance with the Toxic Substance Control Act.

No listings within a quarter of a mile radius of the subject site.

PCS Permit Compliance System

PCS is a database which contains data on National Pollutant Discharge Elimination System (NPDES) permit holding facilities. PCS was developed by The U.S. Environmental Protection Agency to meet the information needs of the NPDES program under the Clean Water Act. PCS tracks permit, compliance, and enforcement states of NPDES facilities.

No listings within a quarter of a mile radius of the subject site.

AFS AIRS Facility System

AFS contains emissions and compliance data on air pollution point sources tracked by the U.S. EPA and state and local environmental regulatory agencies. There are seven "criteria pollutants" for which data must be reported to EPA and stored in AIRS: PM10 (particulate matters less than 10 microns in size), carbon monoxide, sulfur dioxide, nitrogen dioxide, lead, reactive volatile organic compounds (VOC), and ozone.

AFS replaces the former Compliance Data System (CDS), the National Emission Data System (NEDS), and the Storage and Retrieval of Aeromatic Data (SAROAD).

This list has been researched within a quarter of a mile radius of the subject site.

PG&E- DELEVAN COMPRESSOR STATI DIRKS RD & RD D OFF HWY 5 0 mile E #13 page 19

PE Section Seven Tracking System (SSTS)

SITES RESERVOIR, MAXWELL

Page: 12

Date: 03-04-2010 Job: DOWR3413-S

SSTS evolved from the FIFRA and TSCA Enforcement System (FATES). SSTS tracks the registration of all pesticide producing establishments and tracks annually the types and amounts of pesticides, active ingredients, and devices that are produced, sold or distributed each year.

No listings within a quarter of a mile radius of the subject site.

FIFRA FIFRA/TSCA Tracking System/ National Compliance Database (FTTS/NCDB)

NCDB supports implementation of the Federal Insecticide, Fungicide and Rodenticide Control Act (FIFRA) and the Toxic Substance Control Act (TSCA).

No listings within a quarter of a mile radius of the subject site.

FFIS Federal Facilities Information System (FFIS)

Federal Facilities Information System (FFIS) contains a list of all Treatment Storage and Disposal Facilities (TSDs) owned and operated by federal agencies.

No listings within a quarter of a mile radius of the subject site.

CICIS Chemicals in Commerce Information System (CICIS)

Chemicals in Commerce Information System contains an inventory of chemicals manufactured in commerce or imported for Toxic Substances Control Act regulated commercial purposes. CICIS allows EPA to maintain a comprehensive listing of over 70,000 chemical substances that are manufactured or imported and are regulated under TSCA.

No listings within a quarter of a mile radius of the subject site.

FINDS FINDS EPA Facility Index System

The U.S. Environmental Protection Agency maintains an index system of all facilities which are regulated or have been assigned an identification number for other purposes.

Facilities that have been reported elsewhere in this report will not be listed under this category.

No listings within a quarter of a mile radius of the subject site.

HWIS Hazardous Waste Information System

The Department of Toxic Substance Control, California Environmental Protection Agency, maintains a a data base keeping track of the movement and disposal of hazardous waste. The data is used to support the Tanner legislation, AB 2948.

Status Codes: EPA Facility Permit Number

CAL - State permanent number

CAC - State provisional or emergency number

CAH - State prov or perm number for household hazardous waste collections

CAI - State permanent number for exotic pest detection

CAS - State permanent number issued by county for emergency response

CAE - State prov number for hazardous waste removal caused by natural disasters

Date: 03-04-2010 Job: DOWR3413-S

CAX - State permanent or provisional number issued prior to 1987. No longer used.

CLU - State permanent number issued by county for clandestine lab cleanup

CAR - Federal permanent number

CA - Federal permanent number

CAD - Federal permanent or provisional number. State provisional before 1988.

CAT - Federal permanent number

CAP - Federal provisional or emergency number

This list has been researched within a quarter of a mile radius of the subject site.

EMERALD FARMS SWINERTON & WALBERG DELEVAN PR PG&E-DELEVAN COMPRESSOR STA PG&E PCB SPILL SITES 4599 MC DERMOTT RD DIRKS & DELEVAN RD DIRKS RD & RD D, OFF HWY 5 PCB SPILL .2 mile E # 5 page 18 0 mile E # 10 page 18 0 mile E # 12 page 19 unknown location page 20

UST Permitted Underground Storage Tanks - State Water Quality Control Board

The Corteses Bill (AB2013), enacted in 1983, required registration of all underground storage tanks (UST) with the State Water Quality Control Board by July 1, 1984. About 176,000 tanks and surface impounds were registered between 1984 and 1987. An amendment (AB 1413) was passed in 1987, effectively removing the State Board from the registration process starting January 1, 1988. The data reflects the information collected by the state between 1984 and 1987 as well as recent time and includes all tanks and surface impounds in use or closed after 1974.

Home and farm heating fuel tanks with capacities of 1,100 gallons or less and "structures such as sumps, separators, storm drains, catch basins, oil field gathering lines, refinery pipelines, lagoons, evaporation ponds, well cellars, separation sumps, lined and unlined pits, sumps and lagoons" except those defined as UST under HSWA or may be regulated to protect water quality under the Porter-Cologne Water Quality Control Act are excluded.

This list has been researched within a quarter of a mile radius of the subject site.

K.C. WELLS, JR. BANJAMIN P. BABER JIM OWENS CATTLE COMPANY 16N/04W-01,FINKS RD, 16N4W 1 .1 mile SE # 3 page 18 MCDERMOTT RD, 17 32 A unknown location page 20 SITES LADOGA ROAD-WEST OF MAXW17N unknown location page 20

_

ENVIRONMENTAL RECORDS SEARCH

SITES WITH KNOWN ENVIRONMENTAL CONCERNS

Known Environmental Concerns for

SITES RESERVOIR, MAXWELL

Page: 15

Date: 03-04-2010

Job: DOWR3413-S

UNNAMED LOCATION MI 14N/05W-17 M,

COLUSA Map Id 0 mile W

MILS Mineral Industry Location System

Site: UNNAMED LOCATION Address: 14N/05W-17 M,

City: COLUSA

Status:

id: 0060110027

UNKNOWN OPERATION (exp prospect). Commodities include CHROMIUM.

SANDSTONE COMPANY QUARRY MI 17N/04 M, 17N/04W-21 , SWS 4

COLUSA

Map Id 0 mile SE

MILS Mineral Industry Location System

Site: SANDSTONE COMPANY QUARRY Address: 17N/04 M, 17N/04W-21 , SWSWSW

City: COLUSA

Status:

id: 0060110043

SURFACE OPERATION (past producer). Commodities include SAND & GRAVEL.

MCGILVRAY QUARRY MI 17N/04W-28 M, NWNWNW 6

COLUSA

Map Id 0 mile SE

MILS Mineral Industry Location System

Site: MCGILVRAY QUARRY Address: 17N/04W-28 M, NWNWNW

City: COLUSA

Status:

id: 0060110044

SURFACE OPERATION (past producer). Commodities include SAND & GRAVEL.

TALBOT MI 18N/04W-08 M, **7**GLENN Map Id

0 mile N

MILS Mineral Industry Location System

Site: TALBOT

Address: 18N/04W-08 M,

City: GLENN

Status:

Known Environmental Concerns for

SITES RESERVOIR, MAXWELL

Page: 16

Date: 03-04-2010

Job: DOWR3413-S

id: 0060210018

UNDERGROUND OPERATION (devel deposit).

ERNS

Commodities include STONE.

5001 DELEVAN RD **DELEVAN COMPRESSOR STATION ERNS**

8

MAXWELL Map Id 0 mile E

Emergency Response Notification System

DELEVAN COMPRESSOR STATION

Address: 5001 DELEVAN RD

City: **MAXWELL** Status: 0700839893

On 06/24/07 an incident involving 250 gallon(s) of TURBAN OIL, caused by equipment failure, occurred. CALLER REPORTED THAT TURBAN OIL RELEASED FROM A GAS TURBAN WITHIN THE FACILITY ONTO A

CONCRETE STRUCTURE DUE TO EQUIPMENT FAILURE..

NONE.

Emergency Response Notification System

Site:

Address: 5001 DELEVAN RD

City: **MAXWELL** Status: 0500757489

> On 05/02/05 an incident involving 220 gallon(s) of OIL, MISC: TURBINE, caused by equipment failure, occurred. THE CALLER IS REPORTING A RELEASE OF TURBINE OIL INTO A SECONDARY CONTAINMENT AREA DUE

TO A BROKEN HYDRAULIC PIPE..

CLEANUP COMPLETED, MATERIAL SPILLED INTO SECOND CONTAINMENT.

NONE.

ENVIRONMENTAL RECORDS SEARCH

SITES WITH OPERATING PERMITS ONLY

Operating Permits Only for

SITES RESERVOIR, MAXWELL

Page: 18

Date: 03-04-2010

Job: DOWR3413-S

K.C. WELLS, JR. UST 16N/04W-01,FINKS RD, 16N

MAXWELL

Map Id .1 mile SE

3

Underground Storage Tanks

Site: K.C. WELLS, JR.

Address: 16N/04W-01,FINKS RD, 16N4W 1

City: MAXWELL

Status: 00000027164 (198798A)

FARM

1000 gallon, carbon steel tank (regular), installed in 1960

5 **EMERALD FARMS** 4599 MC DERMOTT RD HWIS

> **MAXWELL** Map Id .2 mile E

Hazardous Waste Information System

Site: **EMERALD FARMS**

Address: 4599 MC DERMOTT RD

MAXWELL City:

Status: EPA ID#: CAL000268390

88/89 90/91 92/93 94/95 96/97 98/99 00/01 02/03 04/05

Off-spec, aged or surplus org ton 14945

5025 DELEVAN RD **COLUSA GENERATING STATION RCRA**

> **MAXWELL** Map Id 0 mile E

RCRA Generators

Site: **COLUSA GENERATING STATION**

5025 DELEVAN RD Address:

City: **MAXWELL** Status: L - Large Generator

Permit id#: CAR000188102

Last update 10/29/2007. Activities at this facility include:

Fossil Fuel Electric Power Generation

10 SWINERTON & WALBERG DELEVAN **DIRKS & DELEVAN RD** HWIS

MAXWELL

Map Id 0 mile E

9

Hazardous Waste Information System

Site: SWINERTON & WALBERG DELEVAN PR

Address: **DIRKS & DELEVAN RD**

City: MAXWELL

Status: EPA ID#: CAL000084256 SITES RESERVOIR, MAXWELL

Page: 19

Date: 03-04-2010 Job: DOWR3413-S

88/89 90/91 92/93 94/95 96/97 98/99 00/01 02/03 04/05

Unspec oil cont waste Contaminated soil

.2 .65

ton

ton

MAXWELL

PACIFIC GAS AND ELECTRIC COM RCRA 4780 DIRKS RD

11

Map Id 0 mile E

RCRA Generators

Site: PACIFIC GAS AND ELECTRIC COMPA

Address: 4780 DIRKS RD
City: MAXWELL
Status: S - Small Generator

Permit id#: CAR000200642

Last update 06/01/2009. Activities at this facility include:

Fossil Fuel Electric Power Generation

PG&E-DELEVAN COMPRESSOR STA HWIS DIRKS RD & RD D, OFF HWY 5

RD D, OFF HWY 5

WILLOWS

Map Id 0 mile E

12

Hazardous Waste Information System

Site: PG&E-DELEVAN COMPRESSOR STA Address: DIRKS RD & RD D, OFF HWY 5

City: WILLOWS

Status: EPA ID#: CAD981372824

		88/89	90/91	92/93	94/95	96/97	98/99	00/01	02/03	04/05
Sol without metals (PH >12.5)	ton				.13					
Aq sol with org residues<10%	ton									1.92
Asbestos containing waste	ton	.04	.03	1.8	.02	.91	.84	.02	.25	.01
Inorganic solid waste	ton				.02	.03				
Hydrocarbon solvents	ton				.03				.32	
Unspecified solvent mixture	ton					.08		.02	.19	
Waste oil and mixed oil	ton					3.98			2.5	7.05
Unspec oil cont waste	ton	.35	.87	.12	67.68	4.6	4.9	4.33	24.09	1.12
Latex waste	ton					.04			.02	
Off-spec, aged or surplus org	ton					.12				.05
Unspec organic liquid mixture	ton	.55		.1	.1	.07	.44	.06	.08	.62
Other organic solids	ton					.06			.04	3.8
Paint sludge	ton						.01		.2	.08
Unspecified sludge	ton						2.92			
Empty non-pesticide cont>30 gal	ton				.02					.31
Contaminated soil	ton									7.91

PG&E- DELEVAN COMPRESSOR STA AFS DIRKS RD & RD D OFF HWY 5
PG&E- DELEVAN COMPRESSOR STATI RCRA WILLOWS

Map Id
0 mile E

AIRS Facility System (AFS)

Site: PG&E- DELEVAN COMPRESSOR STATI

Address: DIRKS RD & RD D OFF HWY 5

City: WILLOWS

Status:

SITES RESERVOIR, MAXWELL

Page: 20

Date: 03-04-2010 Job: DOWR3413-S

Uknwn

Map Id

Map Id

Uknwn

Permit id#: CAD981372824

RCRA Generators

Site: PG&E- DELEVAN COMPRESSOR STATI

Address: DIRKS RD & RD D OFF HWY 5

City: WILLOWS
Status: S - Small Generator

Permit id#: CAD981372824

Acknowledge date 03/31/1991. Last update 06/27/2002.

Activities at this facility include: Natural Gas Distribution

Pipeline Transportation of Natural Gas

BANJAMIN P. BABER UST MCDERMOTT RD, 17 32 A

MAXWELL

Underground Storage Tanks

Site: BANJAMIN P. BABER Address: MCDERMOTT RD, 17 32 A

City: MAXWELL

Status: 00000041936 (198798A)

Activity: ARM

550 gallon, single-walled, unlined, steel clad tank (regular), installed in 1949

PG&E PCB SPILL SITES HWIS PCB SPILL Uknwn

SITES

Hazardous Waste Information System

Site: PG&E PCB SPILL SITES

Address: PCB SPILL City: SITES

Status: EPA ID#: CAD981392426

JIM OWENS CATTLE COMPANY UST SITES LADOGA ROAD-WEST OF MA

SITES RANCH

NITEO EADOGA ROAD WEST OF WA

NCH Map Id

Underground Storage Tanks


Site: JIM OWENS CATTLE COMPANY


Address: SITES LADOGA ROAD-WEST OF MAXW17N4W 17

City: SITES RANCH
Status: 00000060465 (198798A)

Activity: RANCHING

tank





ENVIRONMENTAL RECORD SEARCH

for the site


FUNKS RESERVOIR AND DELEVAN PIPELINE CA

performed for

DEPARTMENT OF WATER RESOURCES

03-04-2010





INTRODUCTION

This document, prepared in accordance with ASTM Standard E-1527-05 and 40 CFR 312.26; Reviews of Federal, State, Tribal, and local government records on 03-04-2010 at the request of DEPARTMENT OF WATER RESOURCES, reports the findings of BBL's investigation of environmental concerns in the vicinity of Funks Reservoir And Delevan Pipeline CA.

A total of 50 records were identified, representing 46 separate sites. None of these records relates to the subject site itself.

A total of 24 records with incomplete location information were found that could be close by the subject site.

The identified sites are grouped into two separate categories - sites with known environmental concerns (10) and sites which have just operating permits (36).

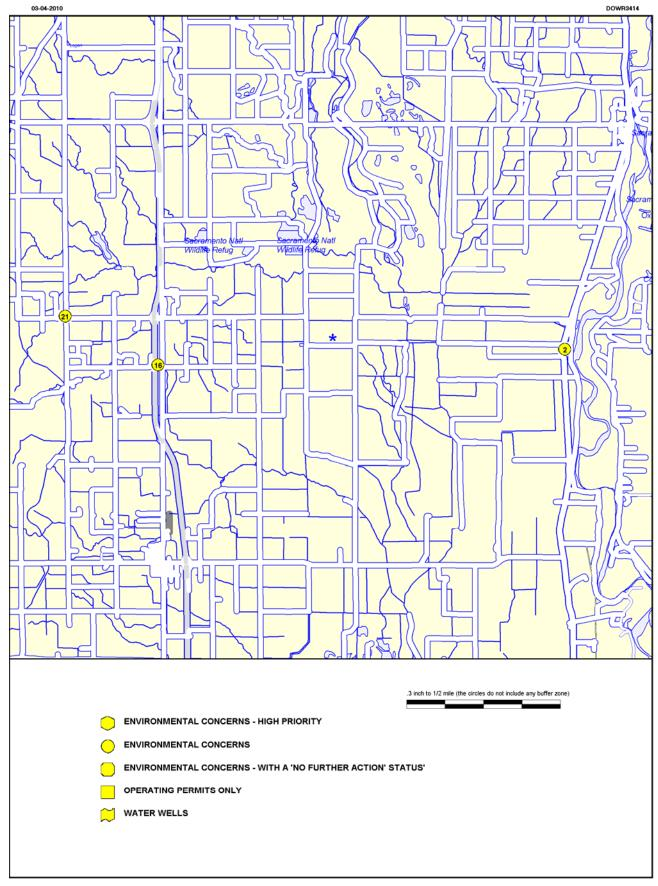
The report is divided into the following segments:

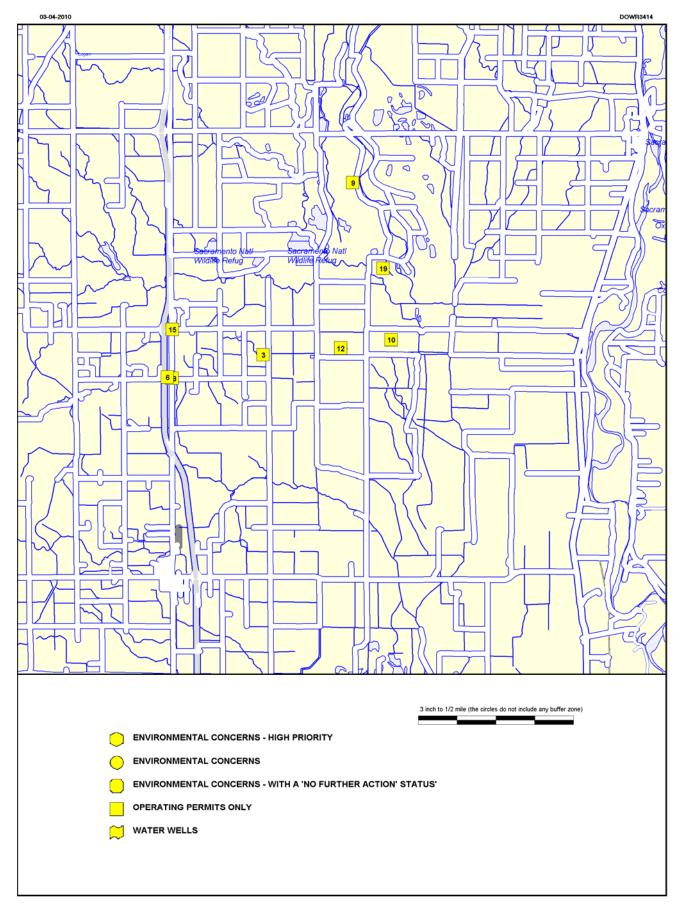
- Overview Table An overview of all the identified records of concern summarized by distance and source.
- Topographic Map of the surrounding area of the subject site.
- Contour Map of the surrounding area of the subject site.
- Present Aerial Photograph of the surrounding area of the subject site.
- Summary listing of the sources investigated and identified records in order of distance to the subject property for each of the categories Known Environmental Concerns and Operating Permits Only.
- Detailed Report listing of the sites with detailed status information.

SUBJECT SITE INFORMATION						
Address	FUNKS RESERVOIR AND DELEVAN PIPELINE	County				
City Present Tenant	CA 95979 N/A	Latitude Longitude	39° 20' 35" 122° 7' 34"			
		Easting Northing Zone	575297m 4355016m 10			

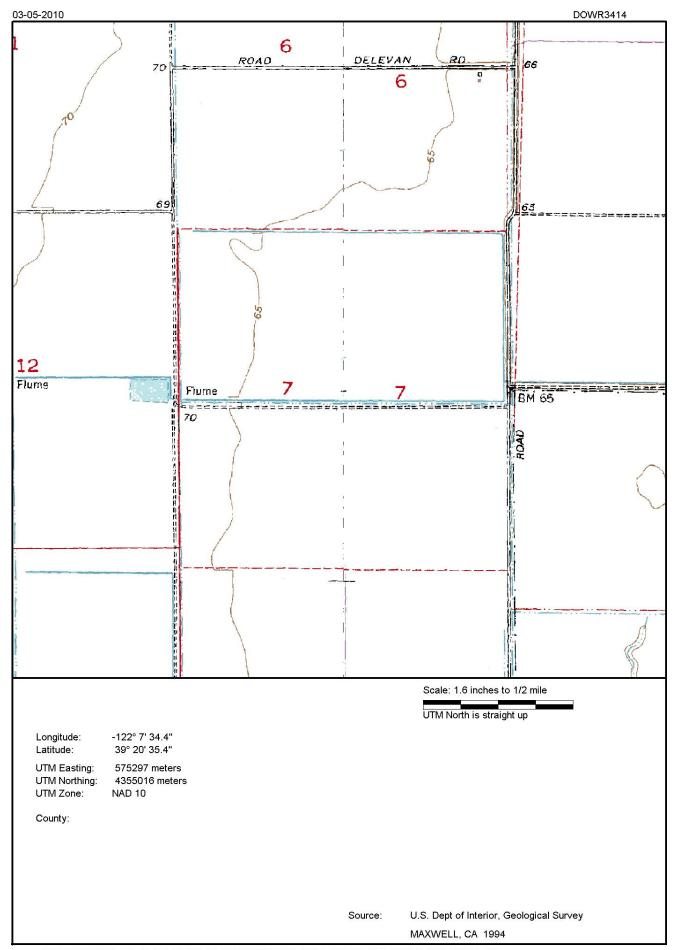
Environmental Concerns	Pag e	Search Dist	Site	< 1/8	1/8- 1/4	1/4- 1/2	1/2- 1/1	area	un kwn	total
National Priority List	1	1 mile								
CERCLIS	1	1 mile								
NFRAP		1 mile								
Federal Facilities	2	1 mile								
Emergency Response Notification System	2	1/2 mile		1			1			2
Hazardous Material Incident Report System	2	subject								
Targeted Brownfields Assessments	2	1 mile								
Site Enforcement Tracking Sytem	3	1 mile								
Enforcement Docket (DOCKET/CDETS)	3	1/2 mile								
C-Docket	3	1/2 mile								
Integrated Compliance Information System	3	1 mile								
CORRACTS	3	1 mile								
RCRA - TSD Facilities	4	1 mile								
Indian LUST/VCP/UST	4	1 mile								
Federal Enforcement Dockets	4	1 mile								
Federal Lead	4	1 mile								
State Response	5	1 mile							ļ	
Voluntary Cleanup Program	5	1/2 mile								
Properties Needing Further Evaluation	5	1/2 mile								
Military Evaluation Sites	5	1 mile 1/2 mile								
Expedited Remedial Action Border Zone	6	1/2 mile								
School Property Evaluation Program	6	1/2 mile					1	1	1	
SMBRPD Land Use Restrictions	6	1/2 mile					1	1	1	
HWMP Deed/Land Use Restrictions	6	1/2 mile				 				
Corrective Action	6	1 mile				 				
Historical Sites	7	1 mile					2			2
CALSITES - No Further Action	7	1/2 mile					_			
Cortese	7	1 mile								
Leaking Underground Storage Tanks	7	1 mile					3			3
Solid Waste Information System	8	1 mile								_
Well Investigation Program	8	1 mile								
Drinking Water Program	8	1 mile								
Toxic Releases	9	1 mile		1			3			4
Land Disposal Sites	9	1 mile					1			1
Toxic Pits	9	1 mile								
Solid Waste Assessment Test	9	1 mile								
Environmental Concern References				2			10			12
Environmental Concern Sites				3			7			10
Operating Permits										
RCRA Generators	10	1/2 mile		2			1			3
SARA Title III,section 313 (TRIS)	10	1/2 mile	1					1		
Nuclear Regulatory Commission Licensees	11	1/2 mile								
PCB Waste Handlers Database	11	1/2 mile								
Permit Compliance System (PCS)	11	1/2 mile								
AIRS Facility System (AFS)	11	1/2 mile								
Section Seven Tracking System	11	1/2 mile		1						1
FIFRA/TSCA tracking system	11	1/2 mile								
Federal Facilities Information System (FFIS)	12	1/2 mile								
Chemicals in Commerce Information System	12	1/2 mile								
FINDS EPA Facility Index System	12	1/2 mile		1						1
Hazardous Waste Information System		1/2 mile		1					3	4
Underground Storage Tanks		1/2 mile		7			1		21	29
Operating Permits References				12			2		24	38
Operating Permits Sites				11			1		24	36
Total References				14			12		24	50
Total Sites										

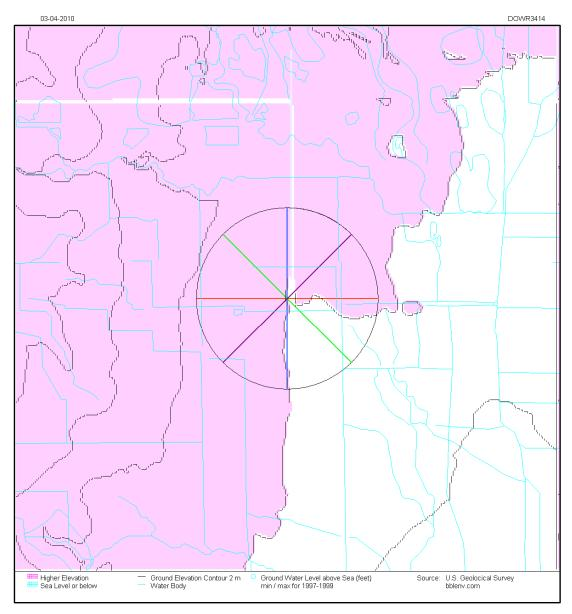
^{*} The classification by distance takes into consideration physical property sizes by assuming a standard size.



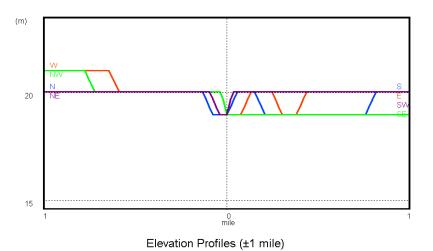


```
03-04-2010
                                                                                                                                                                       DOWR3414
                                                                          17N/02W-12 M, SENESW
17N/03W-11, PO BOX 366, 17NR3W11
        COMPTON LANDING
 3.
4.
        J.E. SCHAGL
        CALIFORNIA NORTHERN RAILROAD
                                                                          CFNR STATION OF DELAVAN NO 05596 MP 138
 5.
6.
7.
       DOHS-COLUSA CO
HARRY F. ARNOLD
                                                                          COLUSA CO
COLUSA PRINCETON RD, 3 MI N OF
       DELEVAN COMPRESSOR STATION
COLUSA GENERATING STATION
L.C. DENNIS CO., INC.-RANCH
                                                                  5001 DELEVAN RD
 8.
9.
                                                                  5025 DELEVAN RD
                                                                          FOUR MILE RD,1 N ON, OFF MAXWE
       DELEVAN NATIONAL WILDLIFE REFU
COLUSA CO AIRPORT
 10.
                                                                          FOUR MILE RD, 17N2W 8
 11.
12.
                                                                          HWY 45
        ST. PATRICK'S HOME RANCH
                                                                          HWY 45 - 7 MI N OF COLUSA
       FRC STEGEMAN STATION
MOLLER AVIATION
13.
14.
                                                                          HWY 45 S
HWY 99 (JUST N OF MAXWELL)
       DEPUE DELEVAN DRYER
JR SIMPLOT SOIL BUILDERS
                                                                          HWY 99 & DELEVAN RD
HWY 99 & LENAHAN RD
 15.
16.
17.
        MOLLER AVIATION
                                                                          HWY 99 JUST NORTH OF MAXWELL
18.
19.
       SIMPLOT SOILBUILDERS MAXWELL SIMPLOT SOILBUILDERS
                                                                          HWY 99 N & LENAHAN RD
HWY 99 W
        BARNES PROPERTY - DELEVAN
                                                                          LORETZ RD
                                                                          MCDERMOTT & DELAVAN RD
NORMAN RD 1/8 MI W OF ARGO
21.
22.
       UNKNOWN
        SIGNAL OIL
23.
       VALLEY AIR SERVICE LTD.
                                                                          PO BOX 178
UNKNOWN LOCATIONS
BANJAMIN P. BABER
                                                                          MCDERMOTT RD, 17 32 A
       MAXWELL VORTAC
CLARKVILLE DUCK CLUB
                                                                          MI DOWN MCDERMOTT RD
NORMAN RD
        FRANK GAROFALO
                                                                          PO BOX 217
       DICK SIBIGLIA
ALDERSON RANCH SUPPLY
                                                                          PO BOX 223
PO BOX 278
        EDWIN DIMON
                                                                          PO BOX 296
        FRED CANNELL
                                                                          RR 1 BOX
RR 1 BOX 226
        DR. EDWIN WORTHAM IV
       OTENWALTER FARM SHOP
CLAYTON GODDARD
                                                                          RR 1 BOX 251, 6 MI N HWY
RR 1 BOX 285
       DAVID A. TORRES
NANCY TORRES
                                                                          RR 1 BOX 470
                                                                          RR 1 BOX 551
        CHARLES LOPES
                                                                          RR 1 BOX 615
       SAME AS ABOVE
GARBUTT FARM
                                                                          RR 1 BOX 661
RR 1 BOX 692
        JOE RONCHETTO
                                                                          RR 1 BOX 710
       FOUR CORNERS STATION
OTENWALTER FARM SHOP
                                                                          RR 1 BOX 950-H
RR 1 BOX N251
       LEWIS TRUCKING
HENRY WOMBLE
                                                                          RT 1 BOX 1128
RT 1 BOX 1735
        KAY WELLER
                                                                          RT 1 BOX 785
       KLAN FARMS & HENRY HANSEN RANC
JIM OWENS CATTLE COMPANY
                                                                          RT 1 BOX 901
                                                                          SITES LADOGA ROAD-WEST OF MAXW17N4W 17
```






Elevation Contour overview map (6*6 mile)



CONTOUR DATA IN THE VICINITY OF THE SUBJECT SITE LOCATED AT FUNKS RESERVOIR AND DELEVAN PIPELINE

03-05-2010 DOWR3414



Scale: 1 inch to 528 feet

UTM North is straight up

Longitude: -122° 7' 34.4"
Latitude: 39° 20' 35.4"

UTM Easting: 575297 meters
UTM Northing: 4355016 meters
UTM Zone: NAD 10

County:

Project: Google Earth

Quadrangle:

Date: Present Film Type: Color

Source: U.S. Dept of Interior, Geological Survey

Date: 03-04-2010 Job: DOWR3414-S

INTRODUCTION

BBL has used its best effort but makes no claims as to the completeness or accuracy of the referenced government sources or the completeness of the search. Our records are frequently updated but only as current as their publishing date and may not represent the entire field of known or potential hazardous waste or contaminated sites. To ensure complete coverage of the subject property and surrounding area, sites may be included in the list if there is any doubt as to the location because of discrepancies in map location, zip code, address, or other information in our sources. For additional information call 858 793-0641.

In accordance with ASTM E-1527-05, the following government sources have been searched for sites at the street address, whithin the distances of the subject location listed below.

FEDERAL SOURCES

NPL National Priority List

EPA has prioritized sites with significant risk to human health and the environment. These sites receive remedial funding under the Comprehensive Environmental Response Conservation and Liability Act (CERCLA).

No listings within 1 mile radius of the subject site.

CERCLISComprehensive Environmental Response, Compensation, and Liability Information System

CERCLIS is a database used by the EPA to track activities conducted under the Comprehensive Environmental Response and Liability Act CERCLA (1980) and the amendment the Superfund Amendments and Reauthorization Act SARA (1986).

Sites to be included are identified primarily by the reporting requirements of hazardous substances Treatment, Storage and Disposal (TSD) facilities and releases larger than specific Reportable Quantities (RQ), established by EPA.

Using the National Oil and hazardous Substance Pollution Contingency Plan(National Contingency Plan) the EPA set priorities for cleanup.

The EPA rates National Contingency Plan sites according to a quantitative Hazard Ranking System (HRS) based on the potential health risk via any one or more pathways: groundwater, surface water, air, direct contact, and fire/explosion.

The EPA and state agencies seek to identify potentially responsible parties(PRP) and ultimately Responsible Parties (RP) who can be required to finance cleanup activities, either directly or through reimbursement of federal Superfund expenditures.

Any Institutional/Engineering controls issued under CERCLA are described in the status detail for each site. Sites delisted from the NPL list are included here.

No listings within 1 mile radius of the subject site.

NFRAP No Further Remedial Action Planned sites (CERCLIS)

Date: 03-04-2010 Job: DOWR3414-S

As of February 1995, CERCLIS sites designated 'No Further Remedial Action Planned' NFRAP have been removed from CERCLIS. NFRAP sites may be sites where, following an initial investigation, no contamination was found, contamination was removed quickly without the site being placed on the NPL, or the contamination was not serious enough to require Federal Superfund action or NPL consideration.

EPA has removed these NFRAP sites from CERCLIS to lift unintended barriers to the redevelopment of these properties. This policy change is part of EPA's Brownfields Redevelopment Program to help cities, states, private investors and affected citizens promote economic redevelopment of unproductive urban sites.

No listings within 1 mile radius of the subject site.

FEDFAC Federal Facilities

As part of the CERCLA program, federal facilities with known or suspected environmental problems, the Federal Facilities Hazardous Waste Compliance Docket is tracked separately to comply with a Federal Court order.

No listings within 1 mile radius of the subject site.

ERNS Emergency Response Notification System

The ERNS is a national computer database used to store information on unauthorized releases of oil and hazardous substances. The program is a cooperative effort of the Environmental Protection Agency, the Department of Transportation Research and Special Program Administration's John Volpe National Transportation System Center and the National Response Center.

There are primarily five Federal statutes that require release reporting the Comprehensive Environmental Response, Compensation and Liability Act (CERCLA) section 103; the Superfund Amendments and Reauthorization Act (SARA) Title III Section 304; the Clean Water Act of 1972(CWA) section 311(b)(3); and the Hazardous Material Transportation Act of 1974(HMTA section 1808(b).

This list has been researched within half of a mile radius of the subject site.

 DELEVAN COMPRESSOR STATION
 5001
 DELEVAN RD
 .9 mile NE
 # 7
 page 16

 5001
 DELEVAN RD
 .9 mile NE
 # 7
 page 16

 UNKNOWN
 MCDERMOTT & DELAVAN RD
 0 mile S
 # 21
 page 18

HMIRS Hazardous Material Incident Report System

The Hazardous Material Report Incident Report Subsystem HMIRS of the Research and Special Programs Administration (RSPA) Hazardous Material Information System was established in 1971 to fulfill the requirements of the Federal hazardous material transportation law. Part 171 of Title 49, Code of Federal Regulations (49 CFR) contains the incident reporting requirements of carriers of hazardous materials. An unintentional release of hazardous materials meeting the criteria set forth in Section 171.16, 49 CFR, must be reported on DOT Form 5800.1. The data from the reports received are subsequently entered in the HAZMAT database.

No listings within the street address of the subject site.

TBA Targeted Brownfields Assessments

Date: 03-04-2010

Job: DOWR3414-S

EPA's Targeted Brownfields Assessment (TBA) program is designed to help states, tribes, and municipalities—especially those without EPA Brownfields Assessment Pilots/Grants—minimize the uncertainties of contamination often associated with brownfields. Targeted Brownfields Assessments supplement and work with other efforts under EPA's Brownfields Program to promote the cleanup and redevelopment of brownfields. EPA's TBA assistance is available through two sources: directly from EPA through EPA Regional Brownfields offices under Subtitle A of the law, and from state or tribal voluntary response program offices receiving funding under Subtitle C of the law

No listings within 1 mile radius of the subject site.

SETS Site Enforcement Tracking System (SETS)

When expanding Superfund monies at a CERCLA (Comprehensive Environmental Response, Compensation and Liability Act) Site, EPA must conduct a search to identify parties with potential financial responsibility for remediation of uncontrolled hazardous waste sites. EPA regional Superfund Waste Management Staff issue a notice letter to the potentially responsible party (PRP). The status field contains the EPA ID number and name of the site where the actual pollution occurred.

No listings within 1 mile radius of the subject site.

DO Enforcement Docket System (DOCKET)/Consent Decree Tracking System (CDETS)

DOCKET tracks civil judicial cases against environmental polluters, while CDETS processes court settlements, called consent decrees.

No listings within half of a mile radius of the subject site.

CD Criminal Docket System (C-DOCKET)

The Criminal Docket System is a comprehensive automated system for tracking criminal enforcement actions. C-Docket handles data for all environmental statues and tracks enforcement actions from the initial stages of investigations through conclusion.

No listings within half of a mile radius of the subject site.

ICIS Integrated Compliance Information System (ICIS)

ICIS is the Integrated Compliance Information System and provides a database that, when complete, will contain integrated Enforcement and Compliance information across most of EPA's programs. The vision for ICIS is to replace EPA's independent databases that contain Enforcement data with a single repository for that information. Currently, ICIS contains all Federal Administrative and Judicial enforcement actions. This information is maintained in ICIS by EPA in the Regional offices and it Headquarters. A future release of ICIS will replace the Permit Compliance System (PCS) which supports the NPDES and will integrate that information with Federal actions already in the system. ICIS also has the capability to track other activities occurring in the Region that support Compliance and Enforcement programs. These include; Incident Tracking, Compliance Assistance, and Compliance Monitoring.

No listings within 1 mile radius of the subject site.

Date: 03-04-2010 Job: DOWR3414-S

RCRA RCRA Violators List (CORRACTS)

The Resource Conservation and Recovery Act of 1976 provides for "cradle to grave" regulation of hazardous wastes. RCRA requires regulation of hazardous waste generators, transporters, and storage/treatment/disposal sites. Evaluation to potential violations, ranging from manifest requirements to hazardous waste discharges, is typically conducted by the US EPA. This database is also known as Corrective Action Report (CORRACTS)

If enforcement is required, it is typically delegated to a state agency.

Any Institutional/Engineeering controls issued under CORRACTS are described in the status detail for each site

No listings within 1 mile radius of the subject site.

RCRA-D Resource Conservation and Recovery Information System - Treatment, Storage & Disposal

The Environmental Protection Agency regulates the treatment, storage and disposal of hazardous material through the Resource Conservation and Recovery Act (RCRA). All hazardous waste TSD facilities are required to notify EPA of their existence by submitting the Federal Notification of Regulated Waste Activity Form (EPA Form 8700-12) or a state equivalent form as well as part A (EPA form 8700-23) and Part B of their Hazardous Waste Permit Application.

Status Codes: I Incinerator

T Storage/Treatment facility other than Incinerator

D Land Disposal Facility

No listings within 1 mile radius of the subject site.

INDN Indian REservation LUST/VCP/UST

This database includes all environmental records from Indian Reservations such as Leaking Underground Tanks (LUST), Voluntary Cleanup Program (VCP) and Underground Storage Tanks (UST)

No listings within 1 mile radius of the subject site.

FD Federal Enforcement Dockets

The US EPA, Office of Enforcement, maintains a list of sites under enforcement by the US EPA.

No listings within 1 mile radius of the subject site.

CALIFORNIA STATE SOURCES

FL State Response Sites - Federal Lead

Date: 03-04-2010

Job: DOWR3414-S

The Site Mitigation and Brownfields Reuse Database (SMBRD) identifies certain high priority hazardous were the U.S. EPA is the lead agency. These sites are typically proposed, on or delisted from the National Priority List.

No listings within 1 mile radius of the subject site.

SR State Response Sites

The Site Mitigation and Brownfields Reuse Database (SMBRD) identifies certain potential hazardous waste sites. These are confirmed release sites where DTSC is involved in remediation, either in a lead or oversight capacity and deemed generally high-priority and high potential risk.

The information has been compiled into this database by the California Environmental Protection Agency, Department of Toxic Substance Control (DTSC) in accordance with Section 25359.6 of the California Health and Safety Code.

No listings within 1 mile radius of the subject site.

VCP Voluntary Cleanup Program

This category contains low threat level properties with either confirmed or unconfirmed releases and the project proponents have requested that DTSC oversee investigation and/or cleanup activities and have agreed to provide coverage for DTSC's costs.

No listings within half of a mile radius of the subject site.

FE Properties Needing Further Evaluation

This category of Envirostor, formerly The Site Mitigation and Brownfields Reuse Program Database SMBRPD, contains properties that are suspected, but unconfirmed, contaminated sites that need or have gone through an investigation and assessment process. If a site is found to have confirmed contamination, it will change from Evaluation to either a State Response or Voluntary Cleanup site type. Sites found to have no contamination at the completion of the investigation and assessment process result in a No Action Required (for Phase 1 assessments) or No Further Action (for Phase 2 assessments) determination.

No listings within half of a mile radius of the subject site.

ME Military Evaluation Sites

This category the Site Mitigation and Brownfields Reuse Program Database SMBRPD, contains Formerly Used Defense Sites (FUDS) and Open or Closed military facilities with confirmed or unconfirmed releases and where DTSC is involved in investigation and/or remediation, either in a lead or support capacity. Sites with confirmed releases are generally considered high-priority and high potential risk.

No listings within 1 mile radius of the subject site.

EP Expedited Remedial Action Program

The Expedited Remedial Action Program is a pilot program limited to 30 sites. These are confirmed release sites worked on by Responsible Parties with oversight of the cleanup by DTSC. These confirmed sites are generally high-priority and high potential risk.

Date: 03-04-2010 Job: DOWR3414-S

No listings within half of a mile radius of the subject site.

BZ Border Zone Properties

These sites went through the Hazardous Waste Property or Border Zone Property evaluation and formal determination process. (Chapter 6.5, Health and Safety Code section 25221.)

No listings within half of a mile radius of the subject site.

SCH School Property Evaluation Program Properties

This category the Site Mitigation and Brownfields Reuse Program Database (SMBRPD), contains proposed and existing school sites that are being evaluated by DTSC for possible hazardous materials contamination. School sites are further defined as Cleanup (remedial actions occurred) or Evaluation (no remedial action ccurred) based on completed activities. All proposed school sites that will receive State funding for acquisition or construction are required to go through a rigorous environmental review and cleanup process under DTSC's oversight.

No listings within half of a mile radius of the subject site.

LUR Brownfields Reuse Program Facility Sites with Land Use Restrictions

The DTSC Site Mitigation and Brownfields Reuse Program (SMBRP) list includes sites cleaned up under the program's oversight and generally does not include current or former hazardous waste facilities that required a hazardous waste facility permit. The list represents land use restrictions that are active. Some sites have multiple land use restrictions.

No listings within half of a mile radius of the subject site.

DR Hazardous Waste Management Program Facility Sites with Deed / Land Use Restriction

The DTSC Hazardous Waste Management Program (HWMP) has developed a list of current or former hazardous waste facilities that have a recorded land use restriction at the local county recorder's office. The land use restrictions on this list were required by the DTSC HWMP as a result of the presence of hazardous substances that remain on site after the facility (or part of the facility) has been closed or cleaned up. The types of land use restriction include deed notice, deed restriction, or a land use restriction that binds current and future owners.

No listings within half of a mile radius of the subject site.

Date: 03-04-2010 Job: DOWR3414-S

Permitted and Corrective Action sites are RCRA-permitted facilities undergoing cleanup activities or permitted to handle Hazardous Waste.

No listings within 1 mile radius of the subject site.

HIS Historical Site

This category of The Site Mitigation and Brownfields Reuse Program Database (SMBRPD), contains sites from an older database where no site type was identified. Most of these sites have a status of Referred or No Further Action. DTSC is working to clean up this data by identifying an appropriate site type for each Historic site.

This list has been researched within 1 mile radius of the subject site.

 MOLLER AVIATION
 HWY 99 JUST NORTH OF MAXWELL
 2. mile N
 # 17 page 18

 SIGNAL OIL
 NORMAN RD 1/8 MI W OF ARGO
 2. mile N
 # 22 page 19

CALS CALSITES - No Further Action

This section includes the sites on the Calsite list, which have been flagged for no further action by the California Environmental Protection Agency, Department of Toxic Substance Control (DTSC) in accordance with Section 25359.6 of the California Health and Safety Code.

No listings within half of a mile radius of the subject site.

CORTESE State of California Office of Planning and Research

This database is a consolidation of information from various sources. It is maintained by the State Office of Planning and Research and lists potential and confirmed hazardous waste or substances sites.

Facilities that have been reported elsewhere in this report will not be included in the listing below.

Status Codes: WRCBT Tank leaks.

Compiled by Water Resource Control Board

DHS1 Abandoned hazardous waste site.

Compiled by Toxic Substance Control Div. of DHS

DHS2 Contaminated public water drinking wells serving less than 200 connections.

Compiled by Env. Health Div. of DHS

DHS3 Contaminated public water drinking wells serving more than 200 connections
DHS5 Sites pursuant to section 25356 of the Health and Safety Code (see BEP)
CWMB Solid waste disposal sites with known migration of hazardous waste

No listings within 1 mile radius of the subject site.

LUST Leaking Underground Storage Tanks - California State

The Leaking Underground Storage Tanks Information System is maintained by the State Water Resource Board pursuant to Section 25295 of the Health and Safety Code.

This section includes tank cases located on militay installation.

Date: 03-04-2010 Job. DOWR3414-S

Status Codes: 0 No action

Leak being confirmed

3A Prel site assessment workplan submitted

3B Prel site assessment underway 5C Pollution characterization

5R Remediation plan

7 Remedial action underway 8 Post remedial action monitoring

Case closed

9 P Case purged from agency list

This list has been researched within 1 mile radius of the subject site.

HWY 99 (JUST N OF MAXWELL) **MOLLER AVIATION** 2. mile N #14 page 17 # 20 page 18 **BARNES PROPERTY - DELEVAN** LORETZ RD 2. mile N VALLEY AIR SERVICE LTD. **PO BOX 178** 2. mile N # 23 page 19

SWIS Solid Waste Information System

As legislated under the Solid Waste Management and Resource Recovery Act of 1972, the California Waste Management Board maintains lists of certain facilities, i.e. Active solid waste disposal sites, Inactive or Closed solid waste disposal sites and Transfer facilities.

No listings within 1 mile radius of the subject site.

WIP Well Investigation Program

The Well Investigation Program (AB1803) identifies groundwater that is already contaminated and empowers the California Department of Health Services and local health officers to order ongoing monitoring programs. The focus of this program is to monitor and protect drinking water.

No listings within 1 mile radius of the subject site.

WQ **Drinking Water Program**

The California Health and Safety Code section 116275-116300 stipulates that it is the intent of the Legislature to improve laws governing drinking water quality to improve upon the minimum requirements of the federal Safe Drinking Water Act Amendments of 1986, to establish primary drinking water standards that are at least as stringent as those established under the federal Safe Drinking Water Act, and to establish a program under this chapter that is more protective of public health than the minimum federal requirements.

In order to provide for the orderly and efficient delivery of safe drinking water the State Department of Health Services collect information on the quality of public drinking water wells under the California Drinking Program.

Below, the latest and maximum analysis of contaminants are reported (only positive reading are included). MCL is the Maximum Contaminant Level or enforceable drinking water standard. RPHL is the Recommended Public Health Level. Additional information is available upon request.

No listings within 1 mile radius of the subject site.

Date: 03-04-2010 Job: DOWR3414-S

REGIONAL SOURCES

NT Toxic Releases

The California Regional Water Quality Control Boards or local Department of Health Services keeps track of toxic releases to the environment. These lists are known as Unauthorized Releases, Spill, Leaks, Investigations and Cleanups (SLIC), Non-Tank Releases, Toxics List or similar, depending on the local agency.

This list has been researched within 1 mile radius of the subject site.

MOLLER AVIATION	HWY 99 (JUST N OF MAXWELL)	mile N	# 14 page 17
JR SIMPLOT SOIL BUILDERS	HWY 99 & LENAHAN RD	0 mile E	# 16 page 17
BARNES PROPERTY - DELEVAN	LORETZ RD	2. mile N	# 20 page 18
J.R. SIMPLOT - DELEVAN**	LORETZ RD	2. mile N	# 20 page 18
VALLEY AIR SERVICE LTD.	PO BOX 178	2. mile N	# 23 page 19

LD Land Disposal Sites

The Land Disposal program managed by the State Water Control Board, regulates the waste discharge to land for treatment, storage and disposal in waste management units. Waste management units include waste piles, surface impoundments, and landfills. California Code of Regulations (CCR) Title 23, (Chapter 15) contains the regulatory requirements for hazardous waste. CCR Title 27, contains the regulatory requirements for wastes other than hazardous waste.

This list has been researched within 1 mile radius of the subject site.

COLUSA CO AIRPORT HWY 45 2. mile N #11 page 16

TPC Toxic Pits

The Toxic Pits Clean-Up Act (Katz Bill) places strict limitations on the discharge of liquid hazardous wastes into surface impoundment, toxic ponds, pits and lagoons. Regional Water Quality Control Boards are required to inspect all surface impoundment annually, in addition, every facility was required to file a Hydrogeological Assessment Report. Recent legislation allows the Department of Health Services to exempt facilities that closed on or before December 31, 1985, if a showing is made that no significant environmental risk remains (AB1046).

Special exemption provisions have been created for surface impoundment that receive mining wastes.

No listings within 1 mile radius of the subject site.

SWAT Solid Waste Assessment Test - Regional

This program, provided for under the Calderon legislation (Section 13273 of the Water Code), requires that disposal sites with more than 50,000 cubic yards of waste provide sufficient information to the regional water quality control board to determine whether or not the site has discharged hazardous substances which will impact the environment.

FUNKS RESERVOIR AND DELEVAN PIPELINE

Page: 10

Date: 03-04-2010 Job: DOWR3414-S

Site operators are required to file Solid Waste Assessment Test reports on a staggered basis. Operators of the 150 highest ranking (Rank 1) sites were required to submit Solid Waste Assessment Tests by July 1, 1987, Rank 2 in 1988 and so on.

Operators submit water quality tests to the Regional Water Quality Control Board, describing surface and groundwater quality and supply; and the geology within 1 mile of the site. Air quality tests are submitted to the local Air Quality Management District or Air Pollution Control District.

This program is currently not funded and thus not updated.

Status Codes: Facilities or sites are ranked within each region on a scale 1-15 according to priority.

No listings within 1 mile radius of the subject site.

OPERATING PERMITS

Various agencies issue operating permits or regulate the handling, movements, storage and disposal of hazardous materials and require mandatory reporting. The inclusion in this section does not imply that an environmental problem exists presently or has in the past.

RCRA-G Resource Conservation and Recovery Information System - Generators

The Environmental Protection Agency regulates generators of hazardous material through the Resource Conservation and Recovery Act (RCRA). All hazardous waste generators are required to notify EPA of their existence by submitting the Federal Notification of Regulated Waste Activity Form (EPA Form 8700-12) or a state equivalent form. The notification form provides basic identification information and specific waste activities.

Status Codes:

- L Generators who generate at least 1000 kg/mo of non-acutely hazardous waste
- (or 1 kg/mo of acutely hazardous waste).
- S Generators who generate 100 kg/mo but less than 1000 kg/mo of non-acutely haz waste.
- T Transporter.

This list has been researched within half of a mile radius of the subject site.

CALIFORNIA NORTHERN RAILROAD DOHS-COLUSA CO COLUSA GENERATING STATION CFNR STATION OF DELAVAN NO 05596 0 mile
COLUSA CO 0 mile
5025 DELEVAN RD .8 mile S

4 page 21

5 page 21

page 22

8

SARA SARA Title III, section 313 (TRIS)

Title III of the Superfund Amendments and Reauthorization Act, Section 313, also known as Emergency Planning and Community Right-to-Know Act of 1986 requires owners or operators of facilities with more than 10 employees and are listed under Standard Industrial Classification(SIC) Codes 20 through 39 to report the manufacturing, processing or use of more than a threshold of certain chemical or chemical categories listed under section 313. This data base is also known as Toxic Release Information System (TRIS).

Below summary information for the last five year period is reported grouping the releases into air, water, underground injection, land, public offsite treatment (potw) and transportation offsite.

Date: 03-04-2010 Job: DOWR3414-S

No listings within half of a mile radius of the subject site.

NC Nuclear Regulatory Commission Licensees

The Nuclear Regulatory Commission, Office of Nuclear Material Safety and Safeguards has been mandated (10 CFR Ch 1.42) to protect the public health and safety, the common defense and security, and the environment by licensing, inspection, and environmental impact assessment for all nuclear facilities and activities, and for the import and export of special nuclear material.

No listings within half of a mile radius of the subject site.

PCB PCB Waste Handlers Database

The U.S. Environmental Protection Agency tracks generators, transporters, commercial stores and/or brokers and disposers of PCB's in accordance with the Toxic Substance Control Act.

No listings within half of a mile radius of the subject site.

PCS Permit Compliance System

PCS is a database which contains data on National Pollutant Discharge Elimination System (NPDES) permit holding facilities. PCS was developed by The U.S. Environmental Protection Agency to meet the information needs of the NPDES program under the Clean Water Act. PCS tracks permit, compliance, and enforcement states of NPDES facilities.

No listings within half of a mile radius of the subject site.

AFS AIRS Facility System

AFS contains emissions and compliance data on air pollution point sources tracked by the U.S. EPA and state and local environmental regulatory agencies. There are seven "criteria pollutants" for which data must be reported to EPA and stored in AIRS: PM10 (particulate matters less than 10 microns in size), carbon monoxide, sulfur dioxide, nitrogen dioxide, lead, reactive volatile organic compounds (VOC), and ozone.

AFS replaces the former Compliance Data System (CDS), the National Emission Data System (NEDS), and the Storage and Retrieval of Aeromatic Data (SAROAD).

No listings within half of a mile radius of the subject site.

PE Section Seven Tracking System (SSTS)

SSTS evolved from the FIFRA and TSCA Enforcement System (FATES). SSTS tracks the registration of all pesticide producing establishments and tracks annually the types and amounts of pesticides, active ingredients, and devices that are produced, sold or distributed each year.

This list has been researched within half of a mile radius of the subject site.

OXYCHEM WESTSIDE HWY 99 N & LENAHAN RD 0 mile E # 18 page 24

Date: 03-04-2010 Job: DOWR3414-S

FIFRA FIFRA/TSCA Tracking System/ National Compliance Database (FTTS/NCDB)

NCDB supports implementation of the Federal Insecticide, Fungicide and Rodenticide Control Act (FIFRA) and the Toxic Substance Control Act (TSCA).

No listings within half of a mile radius of the subject site.

FFIS Federal Facilities Information System (FFIS)

Federal Facilities Information System (FFIS) contains a list of all Treatment Storage and Disposal Facilities (TSDs) owned and operated by federal agencies.

No listings within half of a mile radius of the subject site.

CICIS Chemicals in Commerce Information System (CICIS)

Chemicals in Commerce Information System contains an inventory of chemicals manufactured in commerce or imported for Toxic Substances Control Act regulated commercial purposes. CICIS allows EPA to maintain a comprehensive listing of over 70,000 chemical substances that are manufactured or imported and are regulated under TSCA.

No listings within half of a mile radius of the subject site.

FINDS FINDS EPA Facility Index System

The U.S. Environmental Protection Agency maintains an index system of all facilities which are regulated or have been assigned an identification number for other purposes.

Facilities that have been reported elsewhere in this report will not be listed under this category.

This list has been researched within half of a mile radius of the subject site.

DEPUE DELEVAN DRYER HWY 99 & DELEVAN RD 0 mile S #15 page 24

HWIS Hazardous Waste Information System

The Department of Toxic Substance Control, California Environmental Protection Agency, maintains a a data base keeping track of the movement and disposal of hazardous waste. The data is used to support the Tanner legislation, AB 2948.

Status Codes: EPA Facility Permit Number

CAL - State permanent number

CAC - State provisional or emergency number

CAH - State prov or perm number for household hazardous waste collections

CAI - State permanent number for exotic pest detection

CAS - State permanent number issued by county for emergency response

CAE - State prov number for hazardous waste removal caused by natural disasters CAX - State permanent or provisional number issued prior to 1987. No longer used.

CLU - State permanent number issued by county for clandestine lab cleanup

CAR - Federal permanent number

CA - Federal permanent number

CAD - Federal permanent or provisional number. State provisional before 1988.

CAT - Federal permanent number

0 --- !|--- 0

LE COLLACI

Date: 03-04-2010 Job: DOWR3414-S

CAP - Federal provisional or emergency number

This list has been researched within half of a mile radius of the subject site.

SIMPLOT SOILBUILDERS MAXWELL HWY 99 N & LENAHAN RD 0 mile E # 18 page 24 MAXWELL VORTAC 2.8 MI DOWN MCDERMOTT RD unknown location page 25 ALDERSON RANCH SUPPLY **PO BOX 278** unknown location page 26 **LEWIS TRUCKING** RT 1 BOX 1128 unknown location page 30

UST Permitted Underground Storage Tanks - State Water Quality Control Board

The Corteses Bill (AB2013), enacted in 1983, required registration of all underground storage tanks (UST) with the State Water Quality Control Board by July 1, 1984. About 176,000 tanks and surface impounds were registered between 1984 and 1987. An amendment (AB 1413) was passed in 1987, effectively removing the State Board from the registration process starting January 1, 1988. The data reflects the information collected by the state between 1984 and 1987 as well as recent time and includes all tanks and surface impounds in use or closed after 1974.

Home and farm heating fuel tanks with capacities of 1,100 gallons or less and "structures such as sumps, separators, storm drains, catch basins, oil field gathering lines, refinery pipelines, lagoons, evaporation ponds, well cellars, separation sumps, lined and unlined pits, sumps and lagoons" except those defined as UST under HSWA or may be regulated to protect water quality under the Porter-Cologne Water Quality Control Act are excluded.

47N/00/W 44 DO DOV 000 47ND0/W44

This list has been researched within half of a mile radius of the subject site.

J.E. SCHAGL	17N/03W-11, PO BOX 366, 17NR3W11	0 mile S	# 3	page 21
HARRY F. ARNOLD	COLUSA PRINCETON RD, 3 MI N OF	0 mile	# 6	page 21
FREDERIC G. CERNEY	COLUSA PRINCETON RD	0 mile	# 6	page 22
JIMENO RANCHO	COLUSA PRINCETON RD	0 mile	# 6	page 22
PACKER FARMING	COLUSA PRINCETON RD	0 mile	# 6	page 22
L.C. DENNIS CO., INCRANCH	FOUR MILE RD,1 N ON, OFF MAXWE	0 mile	# 9	page 22
GUNNERSFIELD ENTERPRISES, INC.	FOUR MILE RD	0 mile	# 9	page 23
DELEVAN NATIONAL WILDLIFE REFU	FOUR MILE RD, 17N2W 8	0 mile S		page 23
FRC STEGEMAN STATION	HWY 45	2. mile N	# 11	page 17
ST. PATRICK'S HOME RANCH	HWY 45 - 7 MI N OF COLUSA	0 mile S	# 12	page 23
FRC STEGEMAN STATION	HWY 45 S	0 mile S	# 13	page 23
SIMPLOT SOILBUILDERS	HWY 99 W	0 mile	# 19	page 24
MOLLER AIR	HWY 99 W	0 mile	# 19	page 24
BANJAMIN P. BABER	MCDERMOTT RD, 17 32 A	unknown loc	ation	page 25
CLARKVILLE DUCK CLUB	NORMAN RD	unknown loc		page 25
FRANK GAROFALO	PO BOX 217	unknown loc	ation	page 25
DICK SIBIGLIA	PO BOX 223	unknown loc		page 26
DICK SIBIGLIA	PO BOX 223	unknown loc	ation	page 26
EDWIN DIMON	PO BOX 296	unknown loc		page 26
FRED CANNELL	RR 1 BOX	unknown loc	ation	page 27
BERTHA C. GIANNINI	RR 1 BOX	unknown loc		page 27
DR. EDWIN WORTHAM IV	RR 1 BOX 226	unknown loc		page 27
OTENWALTER FARM SHOP	RR 1 BOX 251, 6 MI N HWY	unknown loc		page 27
CLAYTON GODDARD	RR 1 BOX 285	unknown loc		page 27
DAVID A. TORRES	RR 1 BOX 470	unknown loc		page 28
NANCY TORRES	RR 1 BOX 551	unknown loc		page 28
CHARLES LOPES	RR 1 BOX 615	unknown loc		page 28
SAME AS ABOVE	RR 1 BOX 661	unknown loc		page 29
GARBUTT FARM	RR 1 BOX 692	unknown loc		page 29
JOE RONCHETTO	RR 1 BOX 710	unknown loc		page 29
FOUR CORNERS STATION	RR 1 BOX 950-H	unknown loc		page 29
OTENWALTER FARM SHOP	RR 1 BOX N251	unknown loc		page 30
HENRY WOMBLE	RT 1 BOX 1735	unknown loc		page 30
KAY WELLER	RT 1 BOX 785	unknown loc		page 30
KLAN FARMS & HENRY HANSEN RANC	RT 1 BOX 901	unknown loc		page 31
JIM OWENS CATTLE COMPANY	SITES LADOGA ROAD-WEST OF MAXW	17N	unkn	own location
	page 31			

FUNKS RESERVOIR AND DELEVAN PIPELINE

Page: 14

Date: 03-04-2010 Job: DOWR3414-S

_

ENVIRONMENTAL RECORDS SEARCH

SITES WITH KNOWN ENVIRONMENTAL CONCERNS

Known Environmental Concerns for

FUNKS RESERVOIR AND DELEVAN PI

Page: 16

Date:

03-04-2010

Job: DOWR3414-S

COMPTON LANDING MI 17N/02W-12 M, SENESW

2

COLUSA

Map Id 0 mile E

Site: COMPTON LANDING Address: 17N/02W-12 M, SENESW

City: COLUSA

Status:

id: 0060110041

UNKNOWN OPERATION (unknown). Commodities include NATURAL GAS.

DELEVAN COMPRESSOR STATION ERNS 5001 DELEVAN RD

7 Map Id

ERNS MAXWELL

.9 mile NE

Emergency Response Notification System

Site: DELEVAN COMPRESSOR STATION

Address: 5001 DELEVAN RD

City: MAXWELL Status: 0700839893

On 06/24/07 an incident involving 250 gallon(s) of TURBAN OIL, caused by equipment failure, occurred.

CALLER REPORTED THAT TURBAN OIL RELEASED FROM A GAS TURBAN WITHIN THE FACILITY ONTO A

CONCRETE STRUCTURE DUE TO EQUIPMENT FAILURE...

NONE.

Emergency Response Notification System

Site:

Address: 5001 DELEVAN RD

City: MAXWELL Status: 0500757489

On 05/02/05 an incident involving 220 gallon(s) of OIL, MISC: TURBINE, caused by equipment failure, occurred. THE CALLER IS REPORTING A RELEASE OF TURBINE OIL INTO A SECONDARY CONTAINMENT AREA DUE

TO A BROKEN HYDRAULIC PIPE..

CLEANUP COMPLETED, MATERIAL SPILLED INTO SECOND CONTAINMENT.

NONE.

COLUSA CO AIRPORT LD HWY 45

FRC STEGEMAN STATION UST COLUSA

Map Id

2.7 mile N

Land Disposal Sites

Site: COLUSA CO AIRPORT

Address: HWY 45 City: COLUSA Status: OPEN FUNKS RESERVOIR AND DELEVAN PI

Page: 17 Date: 03-04-2010

Job: DOWR3414-S

L10007004564

Underground Storage Tanks

Site: FRC STEGEMAN STATION

Address: HWY 45 City: PRINCETON

Status: 00000030055 (198798A)

Activity: WALNUT PROCESSING/R

1500 gallon, carbon steel tank (regular)

1500 gallon, single-walled, epoxy lined, carbon steel tank (waste oil)

MOLLER AVIATION LUST HWY 99 (JUST N OF MAXWELL)

MOLLER AVIATION

NT

MAXWELL

Map Id

2.6 mile N

Leaking Underground Storage Tanks

Site: MOLLER AVIATION

Address: HWY 99 (JUST N OF MAXWELL)

City: MAXWELL

Status: 1 - Leak being confirmed.

The case, 5S0043364, is managed by the Regional Water Quality Board.

- The leak was confirmed on 01/01/88.

Toxic Releases

Site: MOLLER AVIATION

Address: HWY 99 (JUST N OF MAXWELL)

City: MAXWELL Status: INACT

id: SLT5S0043364 , substance: PHC

JR SIMPLOT SOIL BUILDERS NT HWY 99 & LENAHAN RD 16

MAXWELL Map Id 0 mile E

Toxic Releases

Site: JR SIMPLOT SOIL BUILDERS Address: HWY 99 & LENAHAN RD

City: MAXWELL Status: INACT

id: T10000001183

Known Environmental Concerns for

FUNKS RESERVOIR AND DELEVAN PI

Page: 18 Date: 03-

03-04-2010

Job: DOWR3414-S

MOLLER AVIATION HI HWY 99 JUST NORTH OF MAXWELL

17

MAXWELL

Map Id 2.6 mile N

Historical Sites

Site: MOLLER AVIATION

Address: HWY 99 JUST NORTH OF MAXWELL

City: MAXWELL

Status:

06070006 103194 AGRICULTURAL SERVICES

BARNES PROPERTY - DELEVAN LUST LORETZ RD

BARNES PROPERTY - DELEVAN NT DELEVAN Map Id

J.R. SIMPLOT - DELEVAN** NT 2.6 mile N

Leaking Underground Storage Tanks

Site: BARNES PROPERTY - DELEVAN

Address: LORETZ RD City: DELEVAN

Status: 1 - Leak being confirmed.

The case, 5S7153199, is managed by the Regional Water Quality Board.

Toxic Releases

Site: BARNES PROPERTY - DELEVAN

Address: LORETZ RD City: DELEVAN Status: INACT

id: SLT5S7153199 , substance: MET, PET

Toxic Releases

Site: J.R. SIMPLOT - DELEVAN**

Address: LORETZ RD City: DELEVAN

Status: RI

id: 5-341 , substance: TPH-G, BTEX active

UNKNOWN ERNS MCDERMOTT & DELAVAN RD

21

DELAVAN

Map Id 0 mile S

Emergency Response Notification System

Site: UNKNOWN

Address: MCDERMOTT & DELAVAN RD

City: DELAVAN

Status: 9000017278 700 UNK of AQUA AMMONIA (20%) (04/25/1

Known Environmental Concerns for

FUNKS RESERVOIR AND DELEVAN PI

Page: 19 Date: 03-04-2010

Job: DOWR3414-S

MCDERMOTT AND DELAVAN RD SPILL TO LAND TRUCK OVERTURNED IN IRRIGATION CANAL

SIGNAL OIL HI NORMAN RD 1/8 MI W OF ARGO 22

PRINCETON Map Id 2.6 mile N

Historical Sites

Site: SIGNAL OIL

Address: NORMAN RD 1/8 MI W OF ARGO

City: PRINCETON

Status:

06510020 103194 WHOLESALE TRADE - NONDURABLE GOODS

VALLEY AIR SERVICE LTD. LUST PO BOX 178

VALLEY AIR SERVICE LTD. NT COLUSA

Map Id
2.6 mile N

Leaking Underground Storage Tanks

Site: VALLEY AIR SERVICE LTD.

Address: PO BOX 178 City: COLUSA

Status: 1 - Leak being confirmed.

The case, 5S4073369, is managed by the Regional Water Quality Board.

- The leak was confirmed on 01/01/85.

Toxic Releases

Site: VALLEY AIR SERVICE LTD.

Address: PO BOX 178 City: COLUSA Status: INACT

id: SLT5S4073369 , substance: PHC

ENVIRONMENTAL RECORDS SEARCH

SITES WITH OPERATING PERMITS ONLY

FUNKS RESERVOIR AND DELEVAN PI

Page: 21

Date: 03-04-2010

Job: DOWR3414-S

J.E. SCHAGL UST 17N/03W-11, PO BOX 366, 17NR

3

MAXWELL

Map Id 0 mile S

Underground Storage Tanks

Site: J.E. SCHAGL

Address: 17N/03W-11, PO BOX 366, 17NR3W11

City: MAXWELL

Status: 00000035495 (198798A)

Activity: FARM

tank (unleaded)

CALIFORNIA NORTHERN RAILROAD RCRA CFNR STATION OF DELAVAN NO 0

4

MAXWELL

Map Id 0 mile

RCRA Generators

Site: CALIFORNIA NORTHERN RAILROAD

Address: CFNR STATION OF DELAVAN NO 05596 MP 138

City: MAXWELL Status: N - Non Notifier

Permit id#: CAR000011411

Acknowledge date 05/09/1996. Last update 09/15/2000.

DOHS-COLUSA CO RCRA COLUSA CO 5

COLUSA CO

Map Id 0 mile

RCRA Generators

Site: DOHS-COLUSA CO
Address: COLUSA CO
City: COLUSA CO
Status: S - Small Generator

Permit id#: CAD981403603

Acknowledge date 03/31/1991. Last update 06/27/2002.

HARRY F. ARNOLD UST COLUSA PRINCETON RD, 3 MI N

FREDERIC G. CERNEY UST COLUSA Map Id

JIMENO RANCHO UST 0 mile

PACKER FARMING UST

Underground Storage Tanks

Site: HARRY F. ARNOLD

Address: COLUSA PRINCETON RD, 3 MI N OF

FUNKS RESERVOIR AND DELEVAN PI

Page: 22

Date: 03-04-2010

Job: DOWR3414-S

City: COLUSA

Status: 00000064583 (198798A)

PERSONAL USE

500 gallon, stainless steel tank (regular), installed in 1950

Underground Storage Tanks

FREDERIC G. CERNEY Site: COLUSA PRINCETON RD Address:

City: **PRINCETON**

Status: 00000054028 (198798A)

4000 gallon, epoxy lined, fiberglass tank (regular), installed in 1978

350 gallon, single-walled, unlined, carbon steel tank (waste oil), installed in 1970

Underground Storage Tanks

JIMENO RANCHO Site:

COLUSA PRINCETON RD Address:

PRINCETON City:

Status: 00000022678 (198798A)

GENERAL FARMING

2000 gallon, unlined, carbon steel tank (unleaded) 550 gallon, unlined, carbon steel tank (unleaded)

Underground Storage Tanks

Site: PACKER FARMING Address: COLUSA PRINCETON RD

PRINCETON City: Status: 06000008226 (1993)

5025 DELEVAN RD COLUSA GENERATING STATION **RCRA**

> Map Id .8 mile S

> > 9

8

RCRA Generators

Site: **COLUSA GENERATING STATION**

Address: 5025 DELEVAN RD

Citv: **MAXWELL** Status: L - Large Generator

Permit id#: CAR000188102

Last update 10/29/2007. Activities at this facility include:

Fossil Fuel Electric Power Generation

FOUR MILE RD,1 N ON, OFF MAX L.C. DENNIS CO., INC.-RANCH UST

GUNNERSFIELD ENTERPRISES, INC. MAXWELL UST Map Id 0 mile

MAXWELL

Underground Storage Tanks

L.C. DENNIS CO., INC.-RANCH Site: Address: FOUR MILE RD,1 N ON, OFF MAXWE

MAXWELL City:

FUNKS RESERVOIR AND DELEVAN PI

Page: 23

Date: 03-04-2010 Job: DOWR3414-S

Status: 00028121 (191995A)

Underground Storage Tanks

Site: GUNNERSFIELD ENTERPRISES, INC.

Address: FOUR MILE RD City: MAXWELL

Status: 00000015806 (198798I)

Activity: FARMING

4000 gallon, carbon steel tank (regular), installed in 1976

1000 gallon tank (regular), installed in 1976

1000 gallon, single-walled, carbon steel tank (regular), installed in 1983

DELEVAN NATIONAL WILDLIFE RE UST FOUR MILE RD, 17N2W 8

MAXWELL Map Id 0 mile S

Underground Storage Tanks

Site: DELEVAN NATIONAL WILDLIFE REFU

Address: FOUR MILE RD, 17N2W 8

City: MAXWELL Status: 00000056668 (1987)

Activity: REFUGE

550 gállon, single-walled, unlined, carbon steel tank (waste oil) 550 gallon, single-walled, unlined, carbon steel tank (waste oil)

ST. PATRICK'S HOME RANCH UST HWY 45 - 7 MI N OF COLUSA 12

COLUSA Map Id 0 mile S

Underground Storage Tanks

Site: ST. PATRICK'S HOME RANCH Address: HWY 45 - 7 MI N OF COLUSA

City: COLUSA

Status: 00000061503 (198798A)

Activity: RANCH

500 gallon, carbon steel tank (regular)

FRC STEGEMAN STATION UST HWY 45 S 13

PRINCETON Map Id 0 mile S

Underground Storage Tanks

Site: FRC STEGEMAN STATION

Address: HWY 45 S City: PRINCETON Status: 00000011245 (199598)

FUNKS RESERVOIR AND DELEVAN PI

Page: 24

Date: 03-04-2010 Job: DOWR3414-S

DEPUE DELEVAN DRYER FN HWY 99 & DELEVAN RD 15

WILLIAMS

Map Id 0 mile S

FINDS EPA Facility Index System

Site: DEPUE DELEVAN DRYER Address: HWY 99 & DELEVAN RD

City: WILLIAMS

Status:

Permit id#: CA0002186161

OXYCHEM WESTSIDE PE MAXWELL Map Id 0 mile E

Hazardous Waste Information System

Site: SIMPLOT SOILBUILDERS MAXWELL

Address: HWY 99 N & LENAHAN RD

City: MAXWELL

Status: EPA ID#: CAL000061742

Section Seven Tracking System

Site: OXYCHEM WESTSIDE
Address: HWY 99 N & LENAHAN RD

City: MAXWELL

Status:

Permit id#: CAD980815542

SIMPLOT SOILBUILDERS UST HWY 99 W

MOLLER AIR UST MAXWELL Map Id
0 mile

Underground Storage Tanks

Site: SIMPLOT SOILBUILDERS

Address: HWY 99 W City: MAXWELL

Status: 00000059544 (198798I)

Activity: AG. CHEM & FERTILIZ

5000 gallon, single-walled, unlined, carbon steel tank (regular), installed in 1982

5000 gallon tank (regular), installed in 1982

Underground Storage Tanks

Site: MOLLER AIR Address: HWY 99 W City: MAXWELL

Status: 00000021800 (198798A)

Activity: AGRICULTURAL AIRCRA

1500 gallon tank

FUNKS RESERVOIR AND DELEVAN PI

Page: 25

Date: 03-04-2010

Job: DOWR3414-S

BANJAMIN P. BABER UST MCDERMOTT RD, 17 32 A

Uknwn

Map Id

Underground Storage Tanks

Site: BANJAMIN P. BABER
Address: MCDERMOTT RD, 17 32 A

City: MAXWELL

Status: 00000041936 (198798A)

Activity: ARM

550 gallon, single-walled, unlined, steel clad tank (regular), installed in 1949

MAXWELL

MAXWELL VORTAC HWIS 2.8 MI DOWN MCDERMOTT RD

Uknwn Map Id

MAXWELL

Hazardous Waste Information System

Site: MAXWELL VORTAC

Address: 2.8 MI DOWN MCDERMOTT RD

City: MAXWELL

Status: EPA ID#: CAC000798968

88/89 90/91 92/93 94/95 96/97 98/99 00/01 02/03 04/05

Liq with PCB > 50 mg/l ton 1.57

CLARKVILLE DUCK CLUB UST NORMAN RD

Uknwn Map Id

COLUSA

Underground Storage Tanks

Site: CLARKVILLE DUCK CLUB

Address: NORMAN RD City: COLUSA

Status: 00000027457 (198798I)

Activity: FARM

550 gallon, carbon steel tank (regular), installed in 1980

FRANK GAROFALO UST PO BOX 217 Uknwn

COLUSA

Map Id

Underground Storage Tanks

Site: FRANK GAROFALO Address: PO BOX 217

City: COLUSA

Status: 00000033546 (198798A)

FUNKS RESERVOIR AND DELEVAN PI

Page: 26
Date: 03-04-2010

Job: DOWR3414-S

Activity: FARM

520 gallon, single-walled, unlined, steel clad tank (unleaded), installed in 1968

DICK SIBIGLIA UST PO BOX 223
DICK SIBIGLIA UST PRINCETON Map Id

Underground Storage Tanks

Site: DICK SIBIGLIA
Address: PO BOX 223
City: PRINCETON

Status: 00000048474 (198798I)

350 gallon tank (regular), installed in 1980

Underground Storage Tanks

Site: DICK SIBIGLIA
Address: PO BOX 223
City: PRINCETON
Status: 06000321484 (1993)

ALDERSON RANCH SUPPLY HWIS PO BOX 278 Uknwn

PRINCETON

Map Id

Hazardous Waste Information System

Site: ALDERSON RANCH SUPPLY

Address: PO BOX 278 City: PRINCETON

Status: EPA ID#: CAL000000392

EDWIN DIMON UST PO BOX 296 Uknwn

PRINCETON Map Id

Underground Storage Tanks

 Site:
 EDWIN DIMON

 Address:
 PO BOX 296

 City:
 PRINCETON

 Status:
 00000010925 (198798I)

Activity: HOME

550 gallon, single-walled, carbon steel tank (regular), installed in 1971

FUNKS RESERVOIR AND DELEVAN PI

Page: 27

Date: 03-04-2010

Job: DOWR3414-S

FRED CANNELL UST RR 1 BOX
BERTHA C. GIANNINI UST COLUSA

Wap Id

Underground Storage Tanks

Site: FRED CANNELL Address: RR 1 BOX City: COLUSA

Status: 00043848 (191995A)

Underground Storage Tanks

Site: BERTHA C. GIANNINI

Address: RR 1 BOX City: COLUSA

Status: 00053641 (191995A)

DR. EDWIN WORTHAM IV UST RR 1 BOX 226 Uknwn

COLUSA

Map Id

Underground Storage Tanks

Site: DR. EDWIN WORTHAM IV

Address: RR 1 BOX 226 City: COLUSA

Status: 00000036640 (198798A)

500 gallon, single-walled tank (regular), installed in 1982

OTENWALTER FARM SHOP UST RR 1 BOX 251, 6 MI N HWY Uknwn

COLUSA

Map Id

Underground Storage Tanks

Site: OTENWALTER FARM SHOP Address: RR 1 BOX 251, 6 MI N HWY

City: COLUSA

Status: 00018652 (191995A)

CLAYTON GODDARD UST RR 1 BOX 285

COLUSA

Map Id

Uknwn

Underground Storage Tanks

Site: CLAYTON GODDARD

Address: RR 1 BOX 285

FUNKS RESERVOIR AND DELEVAN PI

Page: 28

Date: 03-04-2010 Job: DOWR3414-S

City: COLUSA

Status: 00000015117 (198798A)

Activity: FARM

550 gallon, carbon steel tank (unleaded)

DAVID A. TORRES UST RR 1 BOX 470

PRINCETON

Uknwn

Map Id

Underground Storage Tanks

 Site:
 DAVID A. TORRES

 Address:
 RR 1 BOX 470

 City:
 PRINCETON

 Status:
 00000008943 (198798A)

550 gallon, carbon steel tank (unleaded), installed in 1975

NANCY TORRES UST RR 1 BOX 551

PRINCETON

Uknwn Map Id

Underground Storage Tanks

Site: NANCY TORRES
Address: RR 1 BOX 551
City: PRINCETON

Status: 00000008547 (198798A)

Activity: FARM 1500 gallon tank (regular)

CHARLES LOPES UST RR 1 BOX 615

PRINCETON

Uknwn

Map Id

Underground Storage Tanks

Site: CHARLES LOPES
Address: RR 1 BOX 615
City: PRINCETON

Status: 00000045336 (198798A)

Activity: PRIVATE

550 gallon, single-walled, carbon steel tank (premium), installed in 40

SAME AS ABOVE UST RR 1 BOX 661

PRINCETON

Uknwn Map Id

FUNKS RESERVOIR AND DELEVAN PI

Page: 29

Date: 03-04-2010

DOWR3414-S Job:

Underground Storage Tanks

SAME AS ABOVE Address: RR 1 BOX 661 **PRINCETON** City: Status: 00000036515 (198798A)

550 gallon, carbon steel tank (unleaded)

PRINCETON

PRINCETON

PRINCETON

GARBUTT FARM UST RR 1 BOX 692

Uknwn

Map Id

Underground Storage Tanks

GARBUTT FARM Site: Address: RR 1 BOX 692 City: **PRINCETON**

Status: 00000027472 (198798A)

> Activity: **FARM** 550 gallon tank (regular)

RR 1 BOX 710 JOE RONCHETTO UST

Uknwn

Map Id

Underground Storage Tanks

JOE RONCHETTO Site: Address: RR 1 BOX 710 City: **PRINCETON**

Status: 00000051892 (198798A)

> Activity: **FARM**

500 gallon, carbon steel tank, installed in 1945

FOUR CORNERS STATION RR 1 BOX 950-H UST

Uknwn

Map Id

Underground Storage Tanks

FOUR CORNERS STATION Site:

Address: RR 1 BOX 950-H **PRINCETON** City: Status: 00000012614 (1987)

GAS STATION

1000 gallon tank (regular), installed in 1959 1000 gallon tank (unleaded), installed in 1959

FUNKS RESERVOIR AND DELEVAN PI

30 Date: 03-04-2010 DOWR3414-S Job:

Page:

Uknwn OTENWALTER FARM SHOP UST **RR 1 BOX N251**

COLUSA

Map Id

Underground Storage Tanks

OTENWALTER FARM SHOP Site:

Address: RR 1 BOX N251 City: COLUSA

Status: 00000044031 (1987)

GAS STATION

10000 gallon, single-walled, unlined, fiberglass tank (unleaded), installed in 1978 10000 gallon, single-walled, unlined, fiberglass tank (regular), installed in 1978 10000 gallon, single-walled, unlined, fiberglass tank (premium), installed in 1978

Uknwn LEWIS TRUCKING HWIS RT 1 BOX 1128

ORLAND

Map Id

Hazardous Waste Information System

LEWIS TRUCKING Site: Address: RT 1 BOX 1128 City: **ORLAND**

Status: EPA ID#: CAX000094243

Uknwn HENRY WOMBLE UST RT 1 BOX 1735

COLUSA

Map Id

Underground Storage Tanks

HENRY WOMBLE Site: Address: RT 1 BOX 1735 City: **COLUSA**

Status: 00000046367 (198798A)

> **FARMING** Activity: 500 gallon tank (unleaded)

Uknwn **KAY WELLER** RT 1 BOX 785 UST

PRINCETON

Map Id

Underground Storage Tanks

Site: KAY WELLER Address: RT 1 BOX 785 City: **PRINCETON**

Status: 00000056738 (198798A)

> Activity: **FARM**

FUNKS RESERVOIR AND DELEVAN PI

Page: 31

Date: 03-04-2010 Job: DOWR3414-S

500 gallon tank (waste oil), installed in 1975

KLAN FARMS & HENRY HANSEN RA UST RT 1 BOX 901 PRINCETON

Uknwn

Map Id

Underground Storage Tanks

Site: KLAN FARMS & HENRY HANSEN RANC

Address: RT 1 BOX 901 City: PRINCETON

Status: 00000052109 (198798A)

Activity: FARMING

5500 gallon, single-walled, unlined, carbon steel tank (waste oil), installed in 1975 300 gallon, single-walled, unlined, carbon steel tank (regular), installed in 1960 500 gallon, single-walled, carbon steel tank (premium), installed in 1962 2000 gallon, single-walled, unlined, carbon steel tank (premium), installed in 1970 300 gallon, single-walled, unlined, carbon steel tank (regular), installed in 1960

JIM OWENS CATTLE COMPANY UST SITES LADOGA ROAD-WEST OF MA

Uknwn

SITES RANCH

Map Id

Underground Storage Tanks

Site: JIM OWENS CATTLE COMPANY

Address: SITES LADOGA ROAD-WEST OF MAXW17N4W 17

City: SITES RANCH Status: 00000060465 (198798A)

Activity: RANCHING

tank

